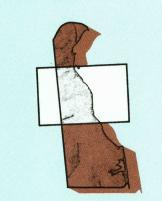


Dover DELAWARE - NEW JERSE' **MARYLAND** 1:100 000-scale planimetric map


39075-A1-PL-1



30 X 60 MINUTE QUADRANGLE

Elevations in meters

- SHOWING
- Highways, roads and other manmade structures
- Water features
- Woodland areas Geographic names



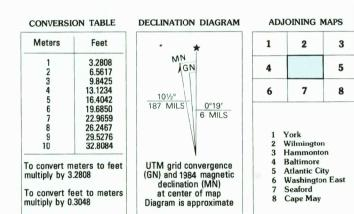
Produced by the United States Geological Survey Compiled from USGS 1:24 000-scale topographic maps dated 1944-1982. Planimetry revised from aerial photographs taken 1981 and other source data. Revised information not field checke Map edited 1984

25 000-foot grid ticks based on Delaware coordinate system, New Jersey coordinate system, and Maryland coordinate system 1927 North American Datum To place on the predicted North American Datum 1983 move the projection lines 7 meters south and 31 meters west There may be private inholdings within the boundaries of the National or State reservations shown on this map

Projection and 10 000-meter grid, zone 18: Universal Transverse

NATIONAL GEODETIC VERTICAL DATUM OF 1929 ELEVATION SHOWN TO THE NEAREST METER

THIS MAP COMPLIES WITH NATIONAL MAP ACCURACY STANDARDS



FOR SALE BY U. S. GEOLOGICAL SURVEY RESTON, VIRGINIA 22092

Topographic Map Symbols

Primary highway, hard surface	MARKET MA	STATE OF THE PARTY
Secondary highway, hard surface		
Light duty road, principal street, hard or improved surface	***************************************	***************************************
Other road or street; trail		
Route marker: Interstate; U. S.; State	\bigcirc	
Railroad: standard gage; narrow gage		
Bridge; overpass; underpass	+	
Tunnel: road; railroad		
Built up area; locality; elevation		• 155
Airport; landing field; landing strip	www.gfboon	/-
National boundary		
State boundary		
County boundary		
National or State reservation boundary	- · · ·	
Land grant boundary		
U. S. public lands survey: range, township; section	***************************************	
Range, township; section line: protracted		
Power transmission line; pipeline		
Dam; dam with lock		Ω
Cemetery; building		
Windmill; water well; spring	· 🗡 💍 o	an
Mine shaft; adit or cave; mine, quarry; gravel pit	□	× ×
Campground; picnic area; U. S. location monument	×	A
Ruins; cliff dwelling	i	Д
Distorted surface: strip mine, lava; sand		
Contours: index; intermediate; supplementary		
Bathymetric contours: index; intermediate		
Stream, lake: perennial; intermittent		
Rapids, large and small; falls, large and small	# C	
Area to be submerged; marsh, swamp		ALL MAN
Land subjec* to controlled inundation; woodland	The state of the s	LOW AWA
Scrub; mangrove		A TO THE TO
Orchard; vineyard		Total total of Tapes 12

USGS MID HISTORICAL MAP ARCHIVES