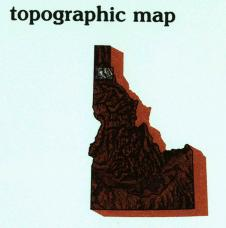


Coeur D'Alene


47116-E1-TM-100

**IDAHO-MONTANA** 1:100 000-scale *metric* 



30 X 60 MINUTE QUADRANGLE SHOWING

- Contours and elevations
- Highways, roads and other manmade structures
- Water features
- Woodland areas
- Geographic names



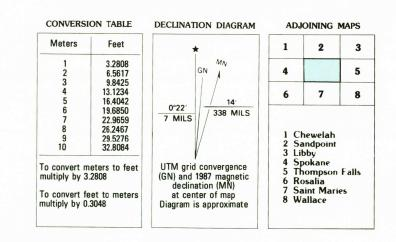
Produced by the United States Geological Survey Compiled from USGS 1:24 000 and 1:62 500-scale topographic maps dated 1961–1985. Planimetry revised from aerial photographs taken 1982 and other source data Revised information not field checked Map edited 1987

Projection and 10 000-meter grid, zone 11 Universal Transverse Mercator 25 000-foot grid ticks based on Idaho coordinate system, west zone. 1927 North American Datum
To place on the predicted North American Datum 1983 move the projection lines 14 meters north and 77 meters east Where omitted land lines have not been established There may be private inholdings within the boundaries of the National or State reservations shown on this map

CONTOUR INTERVAL 50 METERS NATIONAL GEODETIC VERTICAL DATUM OF 1929 ELEVATIONS SHOWN TO THE NEAREST METER

THIS MAP COMPLIES WITH NATIONAL MAP ACCURACY STANDARDS

FOR SALE BY U.S. GEOLOGICAL SURVEY DENVER, COLORADO 80225, OR RESTON, VIRGINIA 22092





## Topographic Map Symbols

Primary highway, hard surface			-
Secondary highway, hard surface			_
Light duty road, principal street, hard or improved surface			
Other road or street; trail	MARKA AND DESCRIPTIONS.		
Route marker: Interstate; U. S.; State	$\bigcap$ $\{$	3 (	
Railroad: standard gage; narrow gage			_
Bridge; overpass; underpass	<del>-) k</del>	<del> </del>	1-
Tunnel: road; railroad	<del></del>	<b>→</b>	$\leftarrow$
Built up area; locality; elevation			155
Airport; landing field; landing strip	maghan _		
National boundary			
State boundary			_
County boundary			_
National or State reservation boundary			_
Land grant boundary			
U. S. public lands survey: range, township; section			
Range, township; section line: protracted			_
Power transmission line; pipeline			_
Dam; dam with lock			Û
Cemetery; building			
Windmill; water well; spring	ž o		~
Mine shaft; adit or cave; mine, quarry; gravel pit	<b>□</b> →	*	×
Campground; picnic area; U. S. location monument	<u>*</u>		•
Ruins; cliff dwelling			
Distorted surface: strip mine, lava; sand			
Contours: index; intermediate; supplementary	/		
Bathymetric contours: index; intermediate		_	/
Stream, lake: perennial; intermittent	~	~	
Rapids, large and small; falls, large and small	<b>*</b>	To the second	+
Area to he suhmerred: march swamp			

A pamphlet describing topographic maps is available on request