
43073-E1-TM-100

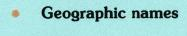
Ticonderoga NEW YORK-VERMONT


1:100 000-scale *metric* topographic map



30 X 60 MINUTE QUADRANGLE SHOWING

- Contours and elevations in meters
- Highways, roads and other manmade structures
- Water features
- Woodland areas
- Woodialid aleas





Produced by the United States Geological Survey
Compiled from USGS 1:24 000 and 1:62 500-scale topographic maps dated 1944–1980. Planimetry revised from aerial photographs taken 1985–86 and other source data. Revised information not field checked. Map edited 1989

Projection and 10 000-meter grid zone 18
Universal Transverse Mercator
25 000-foot grid ticks based on New York coordinate
system, east zone and Vermont coordinate system
1927 North American Datum
To place on the predicted North American Datum 1983 move

the projection lines 3 meters north and 34 meters west There may be private inholdings within the boundaries of the National or State reservations shown on this map

CONTOUR INTERVAL 20 METERS
NATIONAL GEODETIC VERTICAL DATUM OF 1929
ELEVATIONS SHOWN TO THE NEAREST METER

THIS MAP COMPLIES WITH NATIONAL MAP ACCURACY STANDARDS

FOR SALE BY U.S. GEOLOGICAL SURVEY

DENVER, COLORADO 80225, OR RESTON, VIRGINIA 22092

To convert meters to feet multiply by 3.2808

To convert feet to meters multiply by 0.3048

Topographic Map Symbols

Secondary highway, hard surface
Light duty road, principal street, hard or improved surface
Other road or street; trail

Route marker: Interstate; U. S.; State
Railroad: standard gage; narrow gage
Bridge; overpass; underpass
Tunnel: road; railroad
Built up area; locality; elevation
Airport; landing field; landing strip.
National boundary.

State boundary.

County boundary.

Land grant boundary

U. S. public lands survey: range, township; section
Range, township; section line: protracted
Power transmission line; pipeline
Dam; dam with lock
Cemetery; building.

Windmill; water well; spring.

Mine shaft; adt or cave; mine, quarry; gravel pit.

Campground; picnic area; U. S. location monument

Ruins; cliff dwelling.

Distorted surface: strip mine, lava; sand.
Contours: index; intermediate; supplementary.

Bathymetric contours: index; intermediate.

Stream, lake: perennial; intermittent.

Rapids, large and small; falls, large and small.

Area to be submerged; marsh, swamp
Land subject to controlled inundation; woodland.

A pamphlet describing topographic maps is available on request