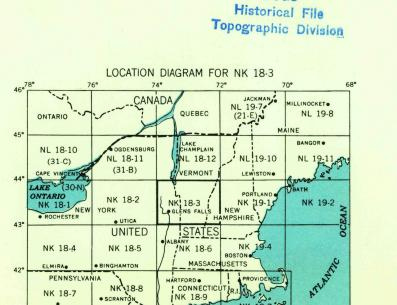
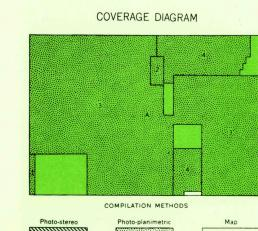





10,000-METER UNIVERSAL TRANSVERSE MERCATOR GRID TICKS, ZONE 18, SHOWN IN BLUE. 147. MAGNETIC DECLINATION FOR THIS SHEET VARIES FROM  $15^{\circ}45^{\circ}$  Westerly for the center of the West edge to  $14^{\circ}60^{\circ}$  Westerly for the center of the East edge. Mean annual change is negligible

R	SALE	BY	U.S.	GEOLC	GICAL	SURVEY,	WASH	INGTON	25, D	. C.		









GLENS FALLS, UNITED STATES N4300-W7200/100x200

