

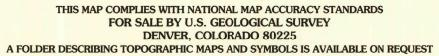
California coordinate system, zone 4 (Lambert conformal conic). Blue 1000-meter Universal Transverse Mercator ticks, zone 11

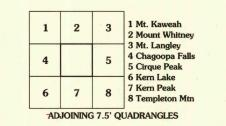
North American Datum of 1983 (NAD 83) is shown by dashed corner ticks The values of the shift between NAD 27 and NAD 83 for 7.5-minute intersections are obtainable from National Geodetic Survey NADCON software Non-National Forest System lands within the National Forest Inholdings may exist in other National or State reservations This map is not a legal land line or ownership document. Public lands are subject to change and leasing, and may have access restrictions; check with local offices. Obtain permission before entering private lands Where omitted, land lines have not been established Unsurveyed land net is not official

UTM GRID AND 1995 MAGNETIC NORTH DECLINATION AT CENTER OF SHEET

CONTOUR INTERVAL 40 FEET

NATIONAL GEODETIC VERTICAL DATUM OF 1929 TO CONVERT FEET TO METERS MULTIPLY BY 0.3048



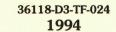


National Forest Trail

384

	Oraver	Sale galaction Activities State
County	Dirt	
National Forest, suitable 61	Composition unspecified	
for passenger cars	Unimproved; 4 wheel drive	<i>4WD</i>
National Forest, suitable for	Trail	
high clearance vehicles	Gate	





DMA 2356 IV NE - SERIES V895