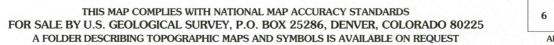
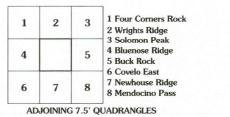


The values of the shift between NAD 27 and NAD 83 for 7.5-minute intersections are obtainable from National Geodetic Survey NADCON software Non-National Forest System lands within the National Forest Inholdings may exist in other National or State reservations This map is not a legal land line or ownership document. Public lands are subject to change and leasing, and may have access restrictions; check with local offices. Obtain permission before entering private lands

UTM GRID AND 2001 MAGNETIC NORTH DECLINATION AT CENTER OF SHEET



TO CONVERT FROM FEET TO METERS, MULTIPLY BY 0.3048

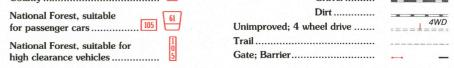


National Forest, suitable for

high clearance vehicles

National Forest Trail

..... 384







NIMA 1363 I NE - SERIES V895