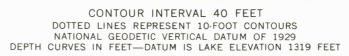


Polyconic projection. 1927 North American datum 10,000-foot grid based on California coordinate system, zone 2 1000-meter Universal Transverse Mercator grid ticks, zone 10, shown in blue Dashed land lines indicate approximate locations

Revisions shown in purple and recompilation of woodland areas compiled from aerial photographs taken 1975 This information not field checked


Purple tint indicates extension of urban areas

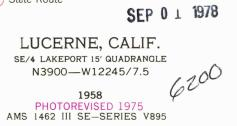


UTM GRID AND 1975 MAGNETIC NORTH DECLINATION AT CENTER OF SHEET

0°07' 2 MILS

THIS MAP COMPLIES WITH NATIONAL MAP ACCURACY STANDARDS FOR SALE BY U. S. GEOLOGICAL SURVEY, DENVER, COLORADO 80225, OR RESTON, VIRGINIA 22092 A FOLDER DESCRIBING TOPOGRAPHIC MAPS AND SYMBOLS IS AVAILABLE ON REQUEST





State Route