

Polyconic projection. 1927 North American Datum 10,000 foot grid based on Illinois Coordinate System, West Zone, and Missouri Coordinate System, East Zone

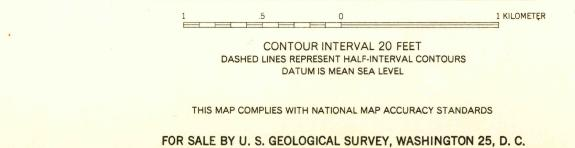
•

ICAPE

.

TRUE N MAGNETIC

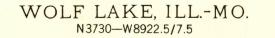
APPROXIMATE MEAN DECLINATION, 1947

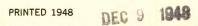


Medium-duty _____ ⁴ LANE _ 6 LANE Unimproved dirt _____ Loose-surface or narrow hard-surface

U & H. S. FILE COPY

Amanaxitana and biticing.





3185