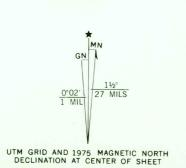
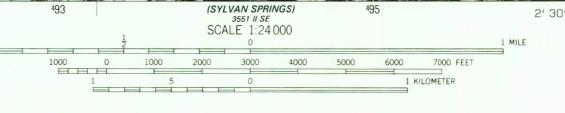
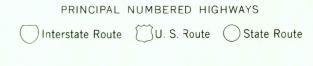
Produced by the Geological Survey in cooperation with the Soil Conservation Service Orthophotograph prepared from 1:80,000-scale aerial photograph taken December 1, 1975 Projection and 10,000-foot grid ticks: Alabama coordinate system, west zone (transverse Mercator) 1000-meter Universal Transverse Mercator grid, zone 16. 1927 North American datum Photoimagery rectified by optical scanning

1 320 0<u>00</u> FEET










USGS Historical File Topographic Division



AMS 3551 II NE—SERIES VO44

THIS MAP COMPLIES WITH NATIONAL MAP ACCURACY STANDARDS FOR SALE BY U. S. GEOLOGICAL SURVEY, RESTON, VIRGINIA 22092