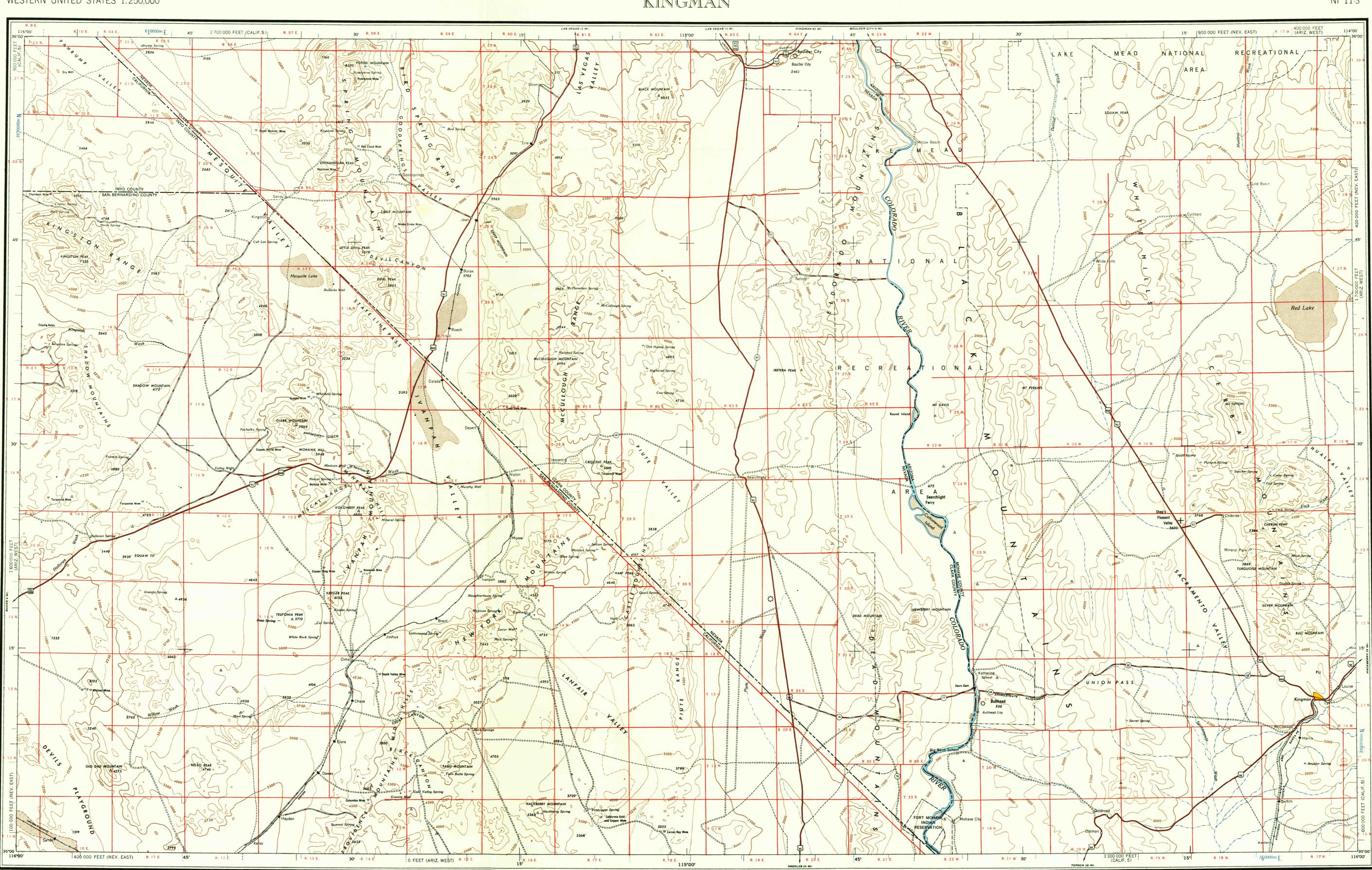
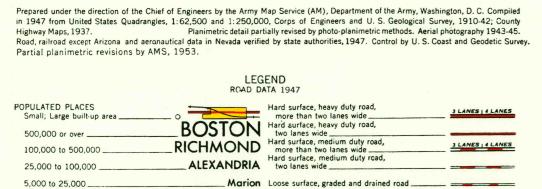
WESTERN UNITED STATES 1:250,000



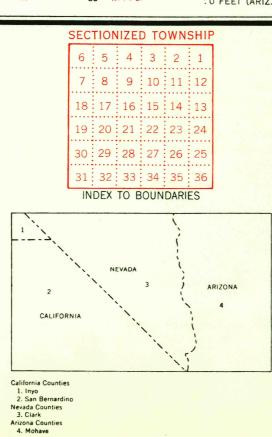


Old Dominion Dirt road; Trail -----

RAILROADS Single track	Multiple track		
Narrow gauge		Mine	
BOUNDARIES International State County	 Military airfield 		ent stream
Park and reservation	Auxiliary airfield	Reef; Lim	iit of danger line ash; Whart, pier flats

1,000 to 5,000

1,000 or less _____



KINGMAN

25 Miles 35 Kilometer 5000 30000 35000 Yards 20000 25000 -----CONTOUR INTERVAL 500 FEET WITH AUXILIARY CONTOURS AT 250 FOOT INTERVALS DATUM IS MEAN SEA LEVEL TRANSVERSE MERCATOR PROJECTION 1927 NORTH AMERICAN DATUM 100.000-FOOT GRIDS BASED ON NEVADA COORDINATE SYSTEM, EAST ZONE, CALIFORNIA

COORDINATE SYSTEM, ZONE 5, AND ARIZONA COORDINATE SYSTEM, WEST ZONE. 10,000-METER UNIVERSAL TRANSVERSE MERCATOR GRID, ZONE 11, SHOWN IN BLUE. 1955 MAGNETIC DECLINATION FOR THIS SHEET VARIES FROM 15°15' EASTERLY FOR THE CENTER OF THE WEST EDGE TO 14°45' EASTERLY FOR THE CENTER OF THE EAST EDGE. MEAN ANNUAL CHANGE IS 0°02' WESTERLY.

Scale 1:250,000

FOR SALE BY U. S. GEOLOGICAL SURVEY, DENVER 25, COLORADO OR WASHINGTON 25, D. C. A FOLDER DESCRIBING TOPOGRAPHIC MAPS AND SYMBOLS IS AVAILABLE ON REQUEST

TOWNSHIP OR RANGE LINE LAND GRANT BOUNDARY

Woodland information available only for areas compiled by photo-planimetric methods and in which no woodland exists. LOCATION DIAGRAM FOR NI 11-3 . MARIPOSA GOLDFIELD CALIENTE NJ 11-7 NJ 11-8 BEAT FRESNO ____NJ 11-10 NJ 11-11 NJ 11-12 LAS VEGAS • TRONA NI 11-2 NI 11-1 BAKERSFIELD LIFORNI NI 11-4 SANTA BARBARA NI 11-5 NI 11-6 LOS ANGELES SAN BERNARDINO

SANTA ANA

NI 11-8

NJ 12-7

NI 12-1

NI 12-4 • PRESCOTT

NI 12-7

NI 12-8

NI 11-9

WILLIAMS

NJ 12-10



INTERIOR-GEOLOGICAL SURVEY, WASHINGTON, D. C.-1960 MR 1646

USCS Historical File COVERAGE DIAGRAM Topographic Division CEDAR CITY . ESCALANTE NJ 12-8/ MARBLE CANYO NJ 12-11 COMPILATION METHODS Photo-planimetric 112-2 A. Large scale topographic map, 1939, reliability good. B. Medium scale topographic maps, 1910-42, reliability fair Dates of aerial photography: 1-1945; 2-1944; 3-1943. NI 12-5



FEB 1 9 1960

4105

KINGMAN, UNITED STATES