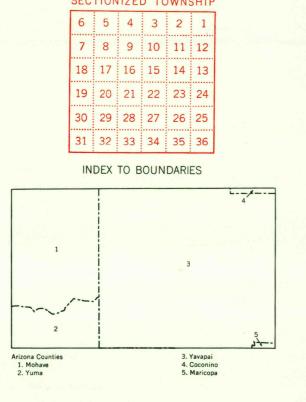
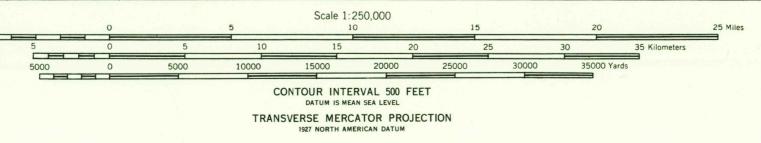


Horizontal control point ______ \(\Delta \) Seaplane base _____ \(\Delta \) Rocks awash; Wharf, pier _


Spot elevation in feet _______. 121 Seaplane anchorage ______ ‡ Foreshore flats____

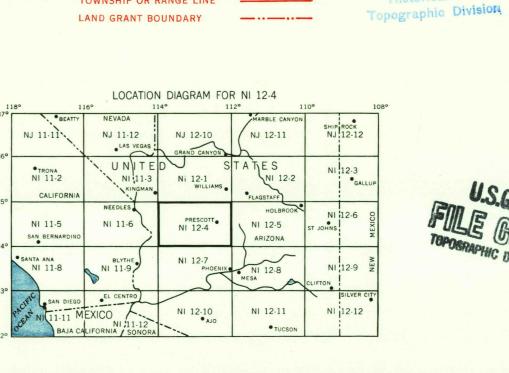


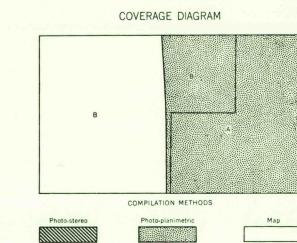



100,000-FOOT GRIDS BASED ON ARIZONA COORDINATE SYSTEM, CENTRAL AND WEST ZONES. 10,000-METER UNIVERSAL TRANSVERSE MERCATOR GRID TICKS, ZONE 12, SHOWN IN BLUE. 1947 MAGNETIC DECLINATION FOR THIS SHEET VARIES FROM 15°00' EASTERLY FOR THE CENTER OF THE WEST EDGE TO 14°30' EASTERLY FOR THE CENTER OF THE EAST EDGE. MEAN ANNUAL CHANGE IS 0°02" WESTERLY.

FOR SALE BY U. S. GEOLOGICAL SURVEY, DENVER 25, COLORADO OR WASHINGTON 25, D. C.









PRESCOTT, UNITED STATES ARIZONA