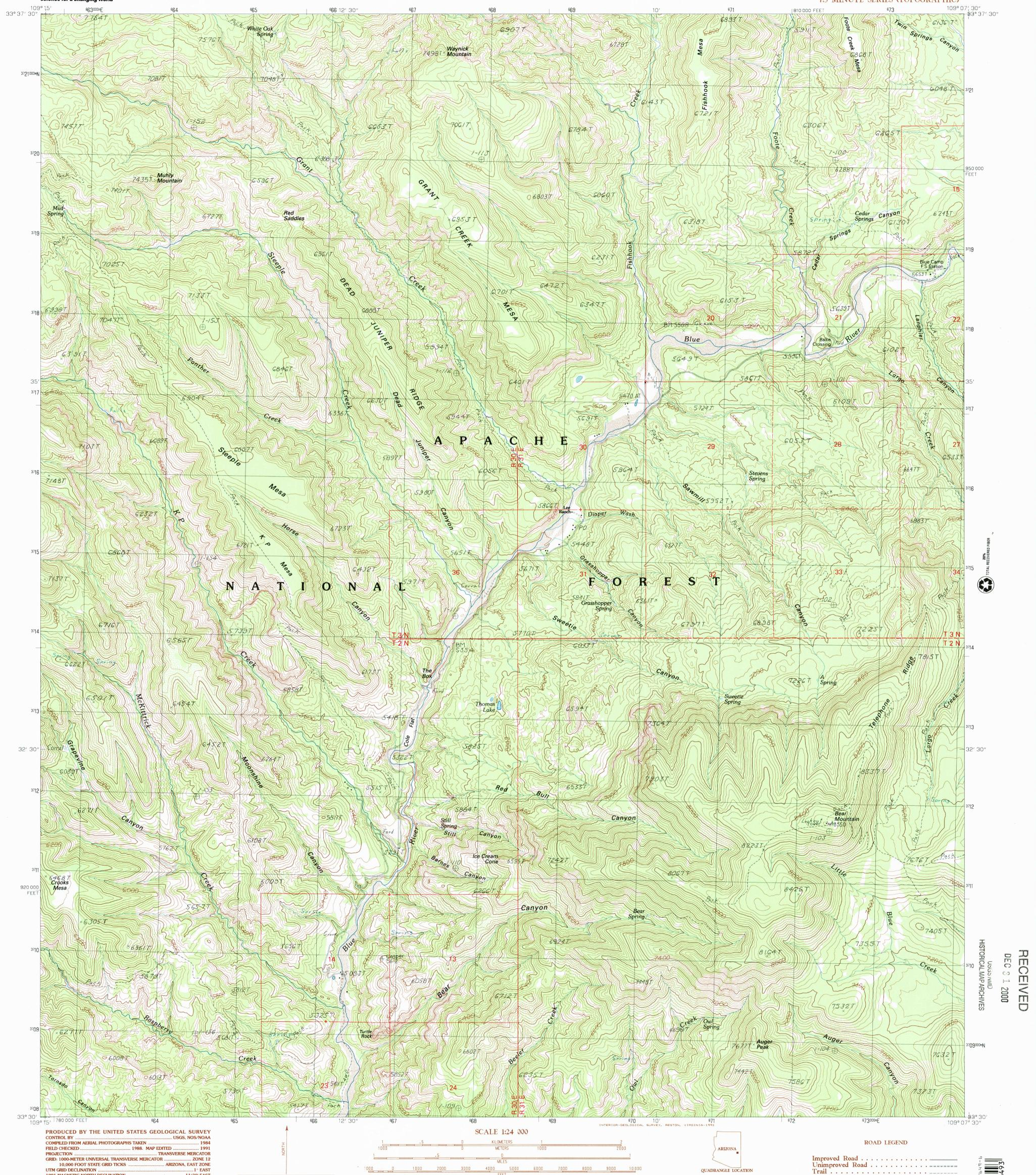


BEAR MOUNTAIN QUADRANGLE ARIZONA-GREENLEE CO.

7.5 MINUTE SERIES (TOPOGRAPHIC)



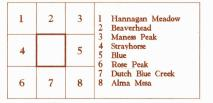
1991 MAGNETIC NORTH DECLINATION ________ 11°30' EAST VERTICAL DATUM _______ NATIONAL GEODETIC VERTICAL DATUM OF 1929 HORIZONTAL DATUM _______ 1927 NORTH AMERICAN DATUM To place on the predicted North American Datum of 1983, move the projection lines as shown by dashed corner ticks (3 meters south and 58 meters east) There may be private inholdings within the boundaries of any Federal and State Reservations shown on this map No distinction made between houses, barns, and other buildings Where omitted, land lines have not been established


PROVISIONAL MAP Produced from original manuscript drawings. Information shown as of date of photography. T-1

CONTOUR INTERVAL 40 FEET

To convert feet to meters multiply by .3048 To convert meters to feet multiply by 3.2808

THIS MAP COMPLIES WITH NATIONAL MAP ACCURACY STANDARDS FOR SALE BY U.S. GEOLOGICAL SURVEY, P.O. BOX 25286, DENVER, COLORADO 80225 A FOLDER DESCRIBING TOPOGRAPHIC MAPS AND SYMBOLS IS AVAILABLE ON REQUEST





ADJOINING 7.5' QUADRANGLE NAMES