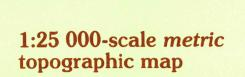





310 000 FEET





7.5 X 15 MINUTE QUADRANGLE SHOWING

- Contours and elevations in meters
- Highways, roads and other manmade structures
- Water features
- Woodland areas
- Geographic names

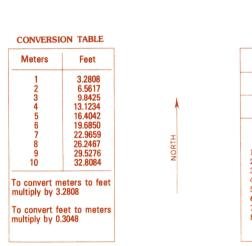


There may be private inholdings within the boundaries of any National or State reservations shown on this map Gray tint indicates area in which selected buildings are shown

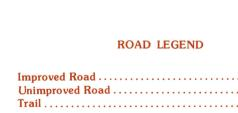
CONTOUR INTERVAL 6 METERS

CONTROL ELEVATIONS SHOWN TO THE NEAREST 0.1 METER OTHER ELEVATIONS SHOWN TO THE NEAREST METER

THIS MAP COMPLIES WITH NATIONAL MAP ACCURACY STANDARDS



FOR SALE BY U.S. GEOLOGICAL SURVEY DENVER, COLORADO 80225, OR RESTON, VIRGINIA 22092



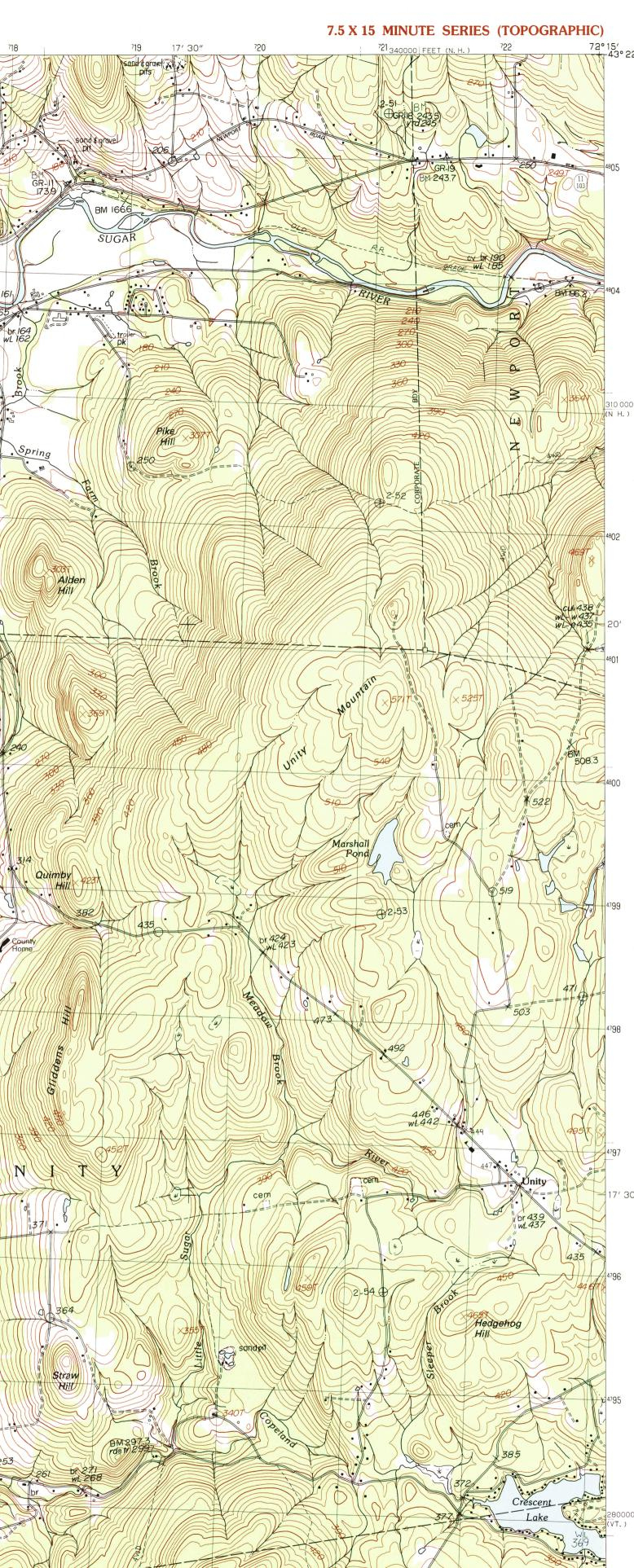
🗍 Interstate Route 🌐 U. S. Route 🔵 State Route

PROVISIONAL MAP Produced from original manuscript drawings. Infor-mation shown as of date of field check



43° 15′

722000mE



14 000

