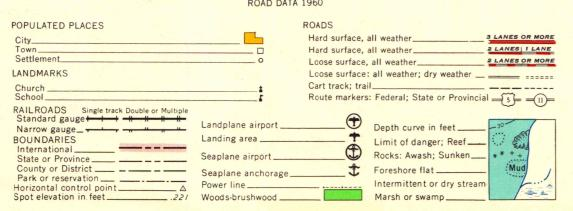
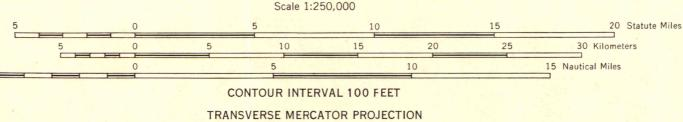
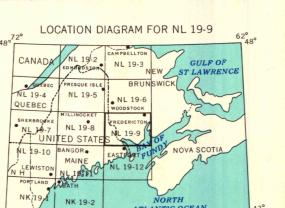


100,000-foot grid based on Maine coordinate system, east zone 10,000-meter Universal Transverse Mercator grid ticks, zone 19, shown in blue





1960 MAGNETIC DECLINATION FOR THIS SHEET VARIES FROM 20°50' WESTERLY FOR THE CENTER OF THE WEST EDGE TO 22°10' WESTERLY FOR THE CENTER OF THE EAST EDGE. MEAN ANNUAL CHANGE IS 0°01' EASTERLY. FOR SALE BY U. S. GEOLOGICAL SURVEY, WASHINGTON 25, D. C.



AUG 24 1976

FREDERICTON, N.B., CAN.; MAINE, U.S.



3700 s250 .U56