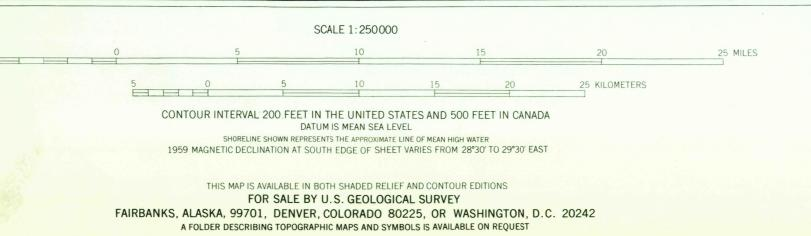
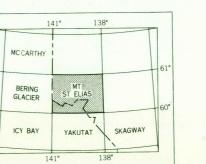



MAPPED, EDITED, AND PUBLISHED BY THE GEOLOGICAL SURVEY
CONTROL BY USGS, USC&GS AND INTERNATIONAL BOUNDARY COMMISSION
TOPOGRAPHY BY PHOTOGRAMMETRIC METHODS FROM AERIAL PHOTOGRAPHS
TAKEN 1961 FIELD ANNOTATED 1959. MAP NOT FIELD CHECKED
CANADIAN PORTION COPIED FROM MOUNT ST. ELIAS QUADRANGLE
(1: 250 000), ARMY SURVEY ESTABLISHMENT, RCE, 1962
UNIVERSAL TRANSVERSE RECEATOR PROJECTION 1927 NORTH AMERICAN DATU

UNIVERSAL TRANSVERSE MERCATOR PROJECTION 1927 NORTH AMERICAN DATUM 100,000 - FOOT GRID BASED ON ALASKA COORDINATE SYSTEM, ZONE 1 10,000 - METER UNIVERSAL TRANSVERSE MERCATOR GRID TICKS, ZONE 7, SHOWN IN BLUE

LAND LINES REPRESENT UNSURVEYED AND UNMARKED LOCATIONS PREDETERMINED BY THE BUREAU OF LAND MANAGEMENT FOLIOS CR-8, AND CR-9, COPPER RIVER MERIDIAN







ROAD CLASSIFICATION

LIGHT-DUTY

USCS

Historical File

Topographic Division

MT. ST. ELIAS, ALASKA-CANADA

959