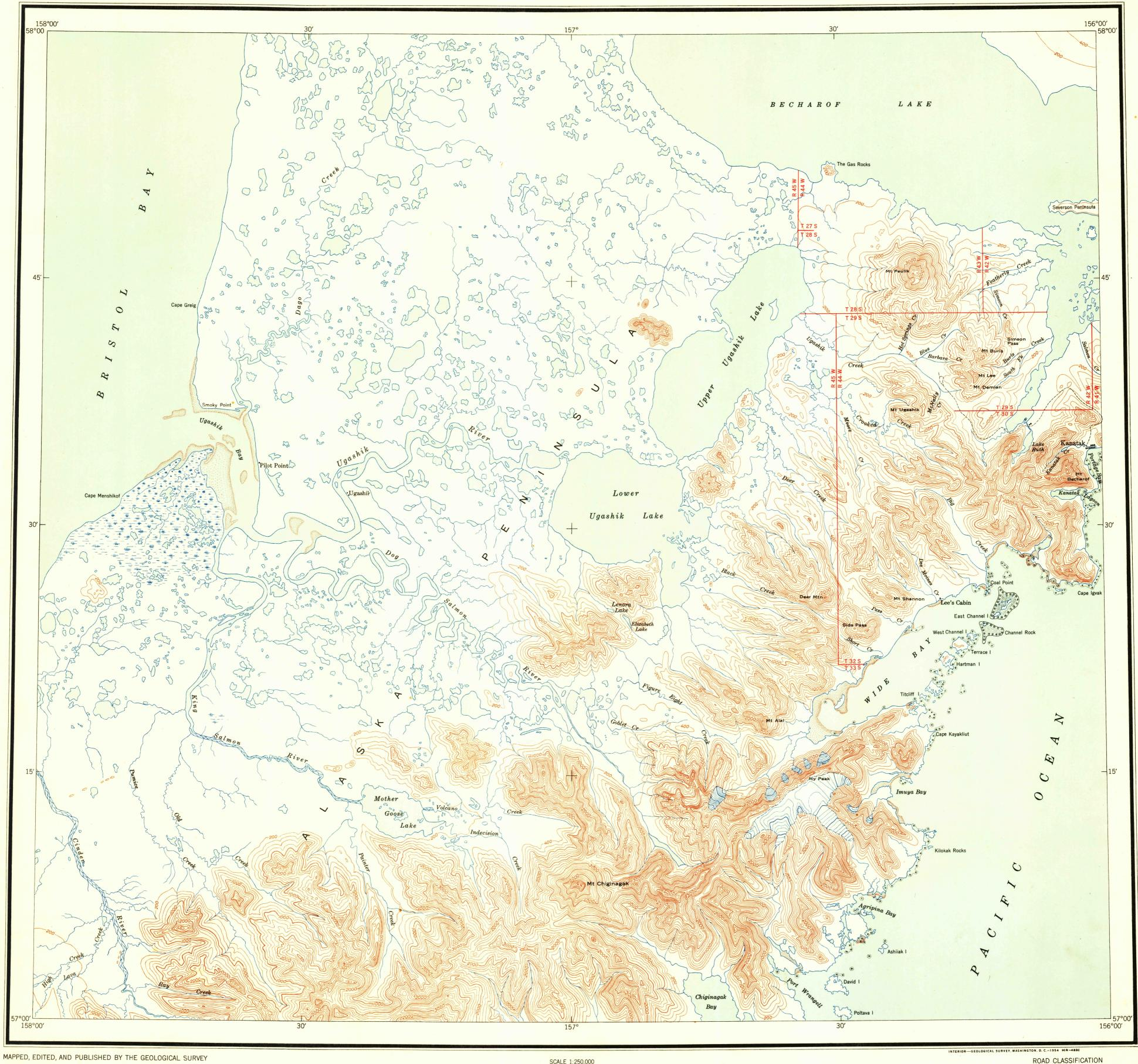


UNITED STATES
DEPARTMENT OF THE INTERIOR
GEOLOGICAL SURVEY

UGASHIK

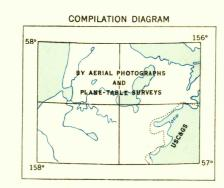
ALASKA RECONNAISSANCE TOPOGRAPHIC SERIES THIRD JUDICIAL DIVISION



MAPPED, EDITED, AND PUBLISHED BY THE GEOLOGICAL SURV CONTROL BY USGS AND USC&GS

TOPOGRAPHY FROM AERIAL PHOTOGRAPHS BY PHOTO-ALIDADE METHODS AND PLANE-TABLE SURVEYS 1921-1922 AND 1925
AERIAL PHOTOGRAPHS TAKEN MAY 1943

POLYCONIC PROJECTION. 1927 NORTH AMERICAN DATUM



SCALE 1:250,000

5 10 15 20 MILES

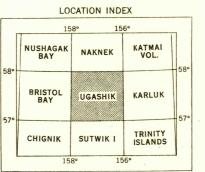
CONTOUR INTERVAL 200 FEET
DATUM IS APPROXIMATELY MEAN SEA LEVEL

1948 MAGNETIC DECLINATION AT SOUTH EDGE OF SHEET VARIES FROM 20°30' EAST TO 21°30' EAST

THIS MAP IS AVAILABLE IN BOTH SHADED RELIEF AND CONTOUR EDITIONS

FOR SALE BY U. S. GEOLOGICAL SURVEY, FEDERAL CENTER, DENVER, COLORADO OR WASHINGTON 25, D. C.

A FOLDER DESCRIBING TOPOGRAPHIC MAPS AND SYMBOLS IS AVAILABLE ON REQUEST



ROAD CLASSIFICATION

ALL WEATHER ROADS DRY WEATHER ROADS

HARD-SURFACE NONE IMPROVED DIRT NONE

OTHER TRAILS UNIMPROVED DIRT NONE

TRAILS TRAI

UGASHIK, ALASKA N5700-W15600/60×120 1948

USCS
Historical File
Topographic Division

