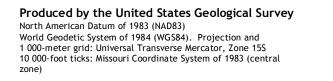


37°45' 92°52'30"



37°45'



<sup>5</sup>12

⁵**1**3

1 540 000 FEET 514

UTM GRID AND 2015 MAGNETIC NORTH DECLINATION AT CENTER OF SHEET

U.S. National Grid

100,000-m Square ID

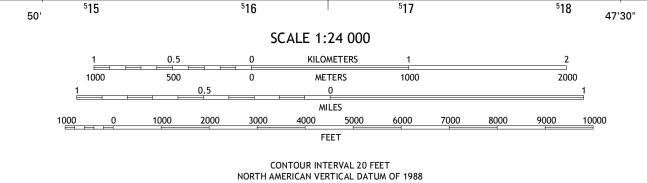
WB

Grid Zone Designation 15S

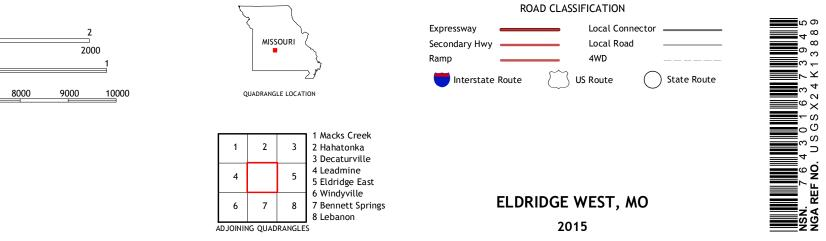
0°7′ 2 MILS 0° 45' 13 MILS

This map is not a legal document. Boundaries may be generalized for this map scale. Private lands within government reservations may not be shown. Obtain permission before entering private lands.

ImageryNAIP,	June 2012
RoadsHER	RE, ©2013
NamesGN	IS, 2013
HydrographyNational Hydrography Data	
ContoursNational Elevation Data	aset, 2005
BoundariesMultiple sources; see metadata file	
Public Land Survey System	BLM, 2011



This map was produced to conform with the National Geospatial Program US Topo Product Standard, 2011. A metadata file associated with this product is draft version 0.6.18



<sup>5</sup>20

<sup>5</sup>19