

41°15'

92°45'

Produced by the United States Geological Survey North American Datum of 1983 (NAD83) World Geodetic System of 1984 (WGS84). Projection and 1 000-meter grid: Universal Transverse Mercator, Zone 15T 10 000-foot ticks: Iowa Coordinate System of 1983 (south zone)

1 850 000FEET

⁵23

⁵24

0° 21 ′ 6 MILS

0° 12′ 4 MILS

U.S. National Grid 100,000-m Square ID

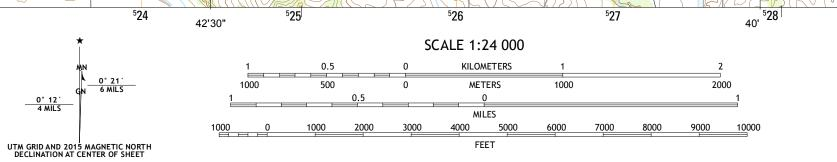
WF

Grid Zone Designation 15T

⁵25

This map is not a legal document. Boundaries may be generalized for this map scale. Private lands within government reservations may not be shown. Obtain permission before entering private lands.

Imagery	NAIP, September 2014	
Roads U.S	. Census Bureau, 2014 - 2015	
Names	GNIS, 2015	
HydrographyNationa	l Hydrography Dataset, 2014	
ContoursNatio	onal Elevation Dataset, 2006	
BoundariesMultiple sources	s; see metadata file 1972 - 2015	
Public Land Survey System	BLM, 2014	
WetlandsFWS National Wet	lands Inventory 1977 - 2014	

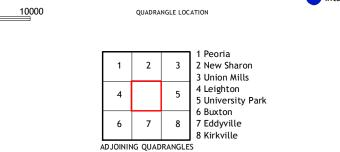


CONTOUR INTERVAL 10 FEET NORTH AMERICAN VERTICAL DATUM OF 1988

This map was produced to conform with the National Geospatial Program US Topo Product Standard, 2011. A metadata file associated with this product is draft version 0.6.19

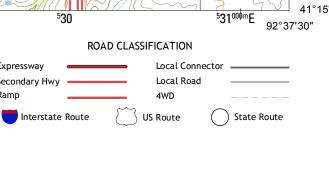
⁵27

⁵**26**



IOWA

⁵29



OSKALOOSA, IA

2015

⁵30

Expressway

Ramp

Secondary Hwy

