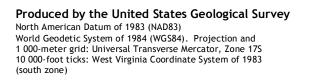


37°30'

80°52'30"

37°30' 80°45'



5**12**

2 010 000 FEET

514

0°7′ 2 MILS

U.S. National Grid 100,000-m Square ID

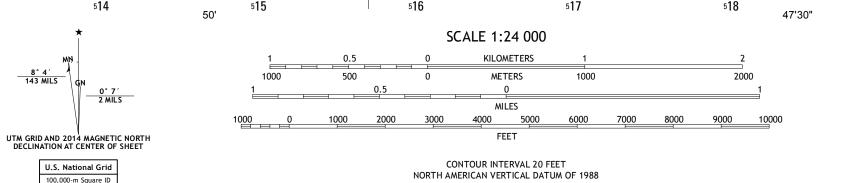
NB

Grid Zone Designatio 17S

8° 4' 143 MILS

This map is not a legal document. Boundaries may be generalized for this map scale. Private lands within government reservations may not be shown. Obtain permission before entering private lands.

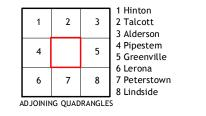
ImageryN	IAIP,	August	2011
Roads		HERE,	©2013
Names		GNIS,	2013
HydrographyNational Hydrogra	aphy	Dataset,	2011
ContoursNational Eleva			
BoundariesMultiple sources; see meta	data	file 1972	- 2013



This map was produced to conform with the National Geospatial Program US Topo Product Standard, 2011. A metadata file associated with this product is draft version 0.6.16



⁵21000mE



520

5**19**

/IRGINIA

QUADRANGLE LOCATION

FOREST HILL, WV 2014