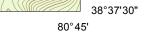
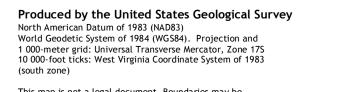


38°37'30" 80°52'30"



6 9 4

NSN. 76430164041



512 2 010 000 FEET

⁵13

8° 18′ 148 MILS

514

0° 7′ 2 MILS

UTM GRID AND 2014 MAGNETIC NORTH DECLINATION AT CENTER OF SHEET

U.S. National Grid

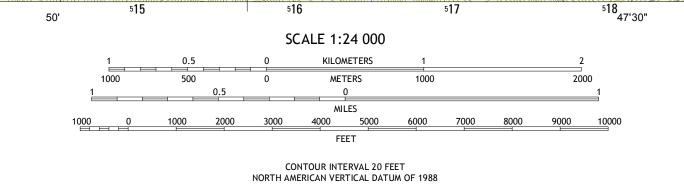
100,000-m Square ID

NC

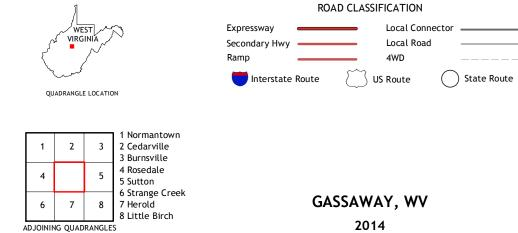
Grid Zone Designatio 17S

This map is not a legal document. Boundaries may be generalized for this map scale. Private lands within government reservations may not be shown. Obtain permission before entering private lands.

ImageryNA	P, July 2011
Roads	HERE, ©2013
Names	GNIS, 2013
HydrographyNational Hydrography	Dataset, 2011
ContoursNational Elevation	Dataset, 2006
BoundariesMultiple sources; see metadata	file 1972 - 2013



This map was produced to conform with the National Geospatial Program US Topo Product Standard, 2011. A metadata file associated with this product is draft version 0.6.16



5**20**

519

2014

521000mE