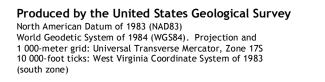






NSN. 7643016404235 NGA REF NO. USGSX24K32006



4**79** 1 900 000 FEET

480

481

UTM GRID AND 2014 MAGNETIC NORTH DECLINATION AT CENTER OF SHEET

> U.S. National Grid 100,000-m Square ID

> > MC

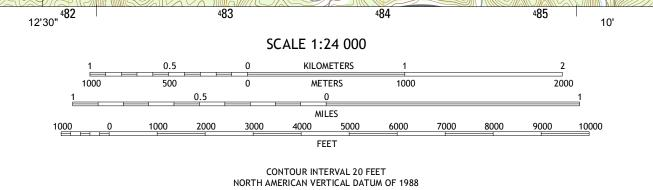
Grid Zone Designation 17S

<u>8° 1′</u> 142 MILS


0° 7′ 2 MILS

This map is not a legal document. Boundaries may be generalized for this map scale. Private lands within government reservations may not be shown. Obtain permission before entering private lands.

Imagery	NAIP, July 20	11
Roads	HERE, ©20	13
Names	GNIS, 20	13
HydrographyNational Hydrography	graphy Dataset, 20	11
ContoursNational Ele	vation Dataset, 20	06
BoundariesMultiple sources; see me	tadata file 1972 - 20	13



This map was produced to conform with the National Geospatial Program US Topo Product Standard, 2011. A metadata file associated with this product is draft version 0.6.16



488 000m E

487

486