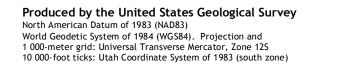






State Route

FS High Clearance Route



1 610 000 FEET

448

UTM GRID AND 2014 MAGNETIC NORTH DECLINATION AT CENTER OF SHEET

U.S. National Grid

100,000-m Square ID

VH

Grid Zone Designation 12S

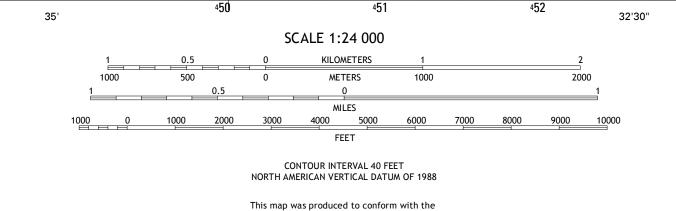
0° 21 ′ 6 MILS

11° 18′ 201 MILS

This map is not a legal document. Boundaries may be generalized for this map scale. Private lands within government reservations may not be shown. Obtain permission before entering private lands.

446

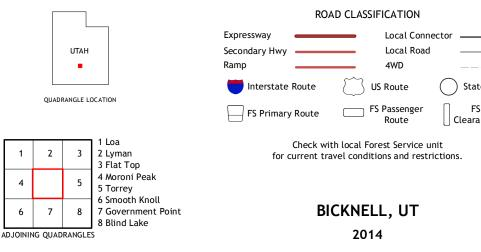
ImageryNAIP, August 2011
Roads HERE, ©2013
Roads within US Forest Service LandsFSTopo Data
with limited Forest Service updates, 2013
NamesGNIS, 2013
HydrographyNational Hydrography Dataset, 2011
Contours
BoundariesMultiple sources; see metadata file 1972 - 2013
Public Land Survey SystemBLM, 2011



451

450

National Geospatial Program US Topo Product Standard, 2011. A metadata file associated with this product is draft version 0.6.16



454

453