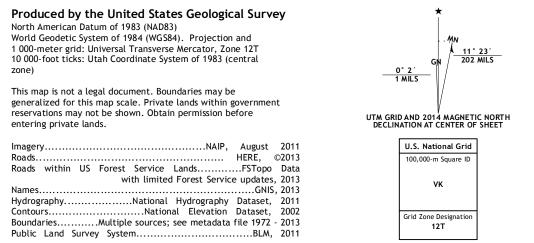




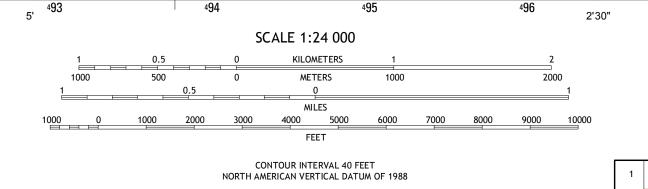
490






1 750 000 FEET

492



494

This map was produced to conform with the National Geospatial Program US Topo Product Standard, 2011. A metadata file associated with this product is draft version 0.6.16



499^{000m}E

498

497

40°00'

NSN. 7643016400266