



4° 39' 83 MILS

0° 6´ 2 MILS

UTM GRID AND 2016 MAGNETIC NORTH DECLINATION AT CENTER OF SHEET

> U.S. National Grid 100,000-m Square ID

> > NU

Grid Zone Designation 14R

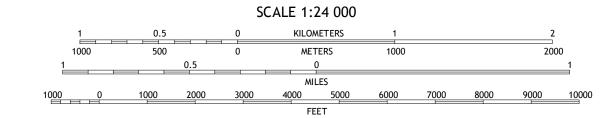
Produced by the United States Geological Survey North American Datum of 1983 (NAD83) World Geodetic System of 1984 (WGS84). Projection and 1 000-meter grid: Universal Transverse Mercator, Zone 14R 10 000-foot ticks: Texas Coordinate System of 1983 (south central zone)

98°52'30"

This map is not a legal document. Boundaries may be generalized for this map scale. Private lands within government reservations may not be shown. Obtain permission before entering private lands.

Imagery	NAIP, August 2	2014
Roads	U.S. Census Bureau, 2014 - 2	2015
Names	GNIS, 2	2015
Hydrography	National Hydrography Dataset, 2	2014
Contours	National Elevation Dataset, 2	2003
Boundaries	Multiple sources; see metadata file 1972 - 2	2015

Wetlands......FWS National Wetlands Inventory 1977 - 2014




⁵18

⁵17

⁵19

CONTOUR INTERVAL 20 FEET NORTH AMERICAN VERTICAL DATUM OF 1988

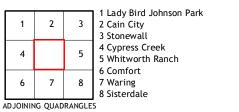
This map was produced to conform with the National Geospatial Program US Topo Product Standard, 2011. A metadata file associated with this product is draft version 0.6.19



⁵22



98°45'



⁵21

47'30"

RAFTER HOLLOW, TX 2016

⁵23^{000m}E