

34°07'30" 100°45'

<sup>3</sup>39

Produced by the United States Geological Survey North American Datum of 1983 (NAD83) World Geodetic System of 1984 (WGS84). Projection and 1 000-meter grid: Universal Transverse Mercator, Zone 14S 10 000-foot ticks: Texas Coordinate System of 1983 (north central zone)

1 290 000 FEET 340

<sup>3</sup>41

0° 57' 17 MILS

I UTM GRID AND 2016 MAGNETIC NORTH DECLINATION AT CENTER OF SHEET

U.S. National Grid


100,000-m Square ID

LC


Grid Zone Designation 14S

<sup>3</sup>42

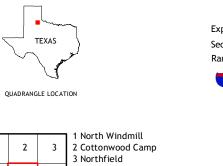
5° 46′ 103 MILS



Wetlands......FWS National Wetlands Inventory 1977 - 2014



This map was produced to conform with the National Geospatial Program US Topo Product Standard, 2011. A metadata file associated with this product is draft version 0.6.19



4 Hornica Creek

5 Fields Canyon 6 Matador 7 Ballard Camp

8 Tee Pee City

<sup>3</sup>48

<sup>3</sup>47

2

7

ADJOINING QUADRANGLES

5

8

4



TURTLE HOLE CAMP, TX 2016

<sup>3</sup>49<sup>000m</sup>E

NSN. 7643016398697 NGA REF NO. USGSX24K46018

100°37'30"