



⁶63

0° 47′ 14 MILS

U.S. National Grid 100,000-m Square ID

PR

Grid Zone Designation 14R

⁶64

3° 51′ 69 MILS

⁶65

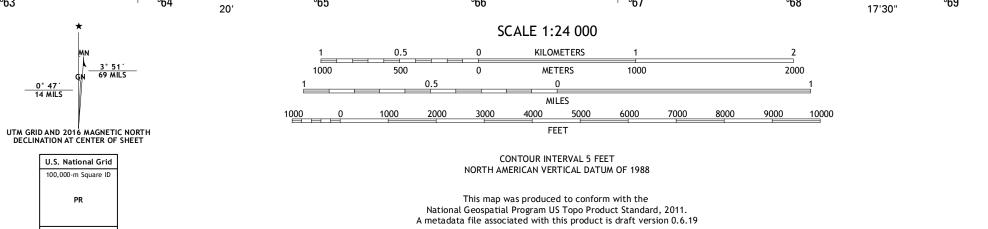
Produced by the United States Geological Survey

North American Datum of 1983 (NAD83) World Geodetic System of 1984 (WGS84). Projection and 1 000-meter grid: Universal Transverse Mercator, Zone 14R 10 000-foot ticks: Texas Coordinate System of 1983 (south zone)

This map is not a legal document. Boundaries may be generalized for this map scale. Private lands within government reservations may not be shown. Obtain permission before entering private lands.

ImageryNAIP, May	2014
Roads U.S. Census Bureau, 2014 -	2015
NamesGNIS,	2015
HydrographyNational Hydrography Dataset,	2014
Contours Dational Elevation Dataset,	2012
BoundariesMultiple sources; see metadata file 1972 -	2015

Wetlands......FWS National Wetlands Inventory 1977 - 2014

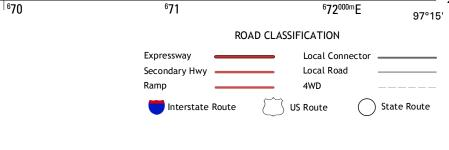


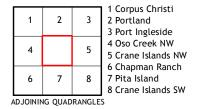
⁶66

⁶67

⁶68

⁶69





QUADRANGLE LOCATION

OSO CREEK NE, TX 2016