



Produced by the United States Geological Survey North American Datum of 1983 (NAD83) World Geodetic System of 1984 (WGS84). Projection and 1 000-meter grid: Universal Transverse Mercator, Zone 15R 10 000-foot ticks: Texas Coordinate System of 1983 (south

2° 58 ′ 53 MILS

<u>1° 25 ′</u> 25 MILS

UTM GRID AND 2016 MAGNETIC NORTH DECLINATION AT CENTER OF SHEET

U.S. National Grid

100,000-m Square ID

ТР


Grid Zone Designation 15R

central and central zones)

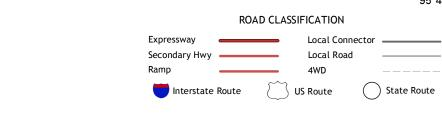
This map is not a legal document. Boundaries may be generalized for this map scale. Private lands within government reservations may not be shown. Obtain permission before entering private lands.

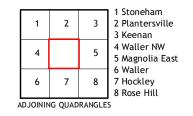
Imagery	NAIP, October 2	2014
Roads	U.S. Census Bureau, 2014 - 2	2015
Names	GNIS, 2	2015
Hydrography	National Hydrography Dataset, 2	2014
Contours	National Elevation Dataset, 2	2010
Boundaries	Multiple sources; see metadata file 1972 - 2	2015

Wetlands......FWS National Wetlands Inventory 1977 - 2014



This map was produced to conform with the National Geospatial Program US Topo Product Standard, 2011. A metadata file associated with this product is draft version 0.6.19





TEXAS

QUADRANGLE LOCATION

MAGNOLIA WEST, TX 2016

NSN. 7 6 4 3 0 1 6 3 9 7 1 4 6 NGA REF NO. USGSX24 K 27 2 5 0

95°45'
