

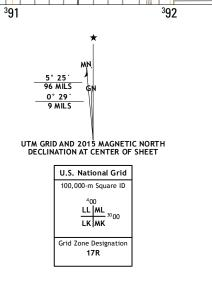


Produced by the United States Geological Survey North American Datum of 1983 (NAD83) World Geodetic System of 1984 (WGS84). Projection and 1 000-meter grid: Universal Transverse Mercator, Zone 17R 10 000-foot ticks: Florida Coordinate System of 1983 (west zone)

620 000 FEET

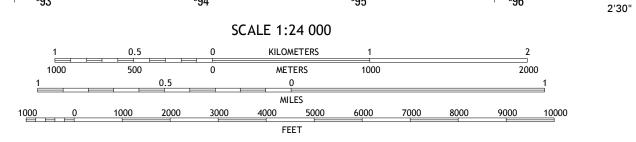
This map is not a legal document. Boundaries may be generalized for this map scale. Private lands within government reservations may not be shown. Obtain permission before entering private lands.

Imagery	NAIP,	, June	2013
Roads	HERE, @	D2013 -	2014
Names		GNIS,	2015
HydrographyNational Hydro	graphy [	Dataset,	2013
ContoursNational Ele			
BoundariesMultiple sources; see me			
Public Land Survey System	••••••	BLM,	2015



<sup>3</sup>93

5'




<sup>3</sup>95

<sup>3</sup>96

<sup>3</sup>97



This map was produced to conform with the National Geospatial Program US Topo Product Standard, 2011. A metadata file associated with this product is draft version 0.6.18





MURDOCK SE, FL 2015

<sup>4</sup>00<sup>000m</sup>E LK MK

Local Connector

Local Road

4WD

US Route

ROAD CLASSIFICATION

\_

82°00'

State Route