



1° 41 ′ 30 MILS

UTM GRID AND 2016 MAGNETIC NORTH DECLINATION AT CENTER OF SHEET

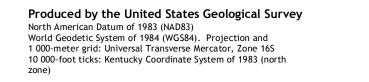
U.S. National Grid

100,000-m Square ID

GH

Grid Zone Designation 16S

5° 49' 104 MILS



This map is not a legal document. Boundaries may be generalized for this map scale. Private lands within government reservations may not be shown. Obtain permission before entering private lands.

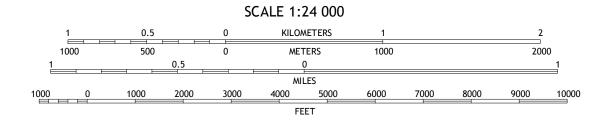
<sup>7</sup>29

38°37'30"

84°22'30"

Imagery	NAIP, July 2014
Roads	U.S. Census Bureau, 2015 - 2016
Names	GNIS, 2016
Hydrography	National Hydrography Dataset, 2014
Contours	National Elevation Dataset, 2002
BoundariesMultip	ole sources; see metadata file 1972 - 2016

Wetlands......FWS National Wetlands Inventory 1977 - 2014



CONTOUR INTERVAL 20 FEET NORTH AMERICAN VERTICAL DATUM OF 1988

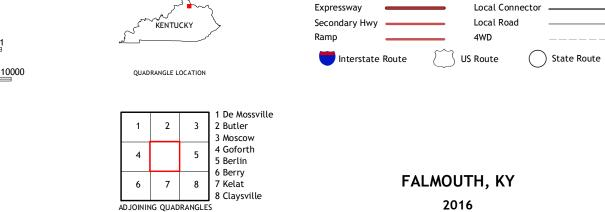
This map was produced to conform with the National Geospatial Program US Topo Product Standard, 2011. A metadata file associated with this product is draft version 0.6.19

<sup>7</sup>34

<sup>7</sup>35

<sup>7</sup>36

17' 30"



<sup>7</sup>38

ROAD CLASSIFICATION

<sup>7</sup>37

57



<sup>7</sup>39<sup>000m</sup>E 84°15'

38°37'30"