

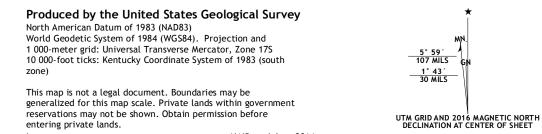
37°30' 83°52'30"

Delvinta <sup>2</sup>52



─ 37°30'

NSN. 7643016368269 NGA REF NO. USGSX24K19998



<sup>2</sup>47 2 190000 FEET

<sup>2</sup>48

5° 59 / 107 MILS GN

U.S. National Grid

100,000-m Square ID

KB

Grid Zone Designation 17S

1° 43 ′ 30 MILS

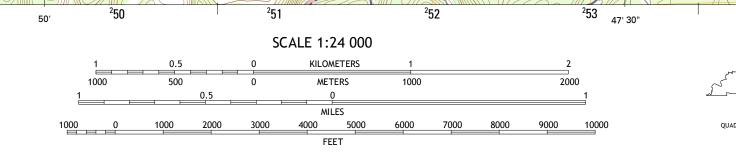
<sup>2</sup>49

<sup>2</sup>50

...NAIP. July 2014 Imagen

1111ager y	NAIP, July 2014
Roads	U.S. Census Bureau, 2015 - 2016
Roads within US	Forest Service LandsFSTopo Data
	with limited Forest Service updates, 2012 - 2016
Names	GNIS, 2016
Hydrography	National Hydrography Dataset, 2014
Contours	National Elevation Dataset, 2002
Boundaries	Multiple sources; see metadata file 1972 - 2016

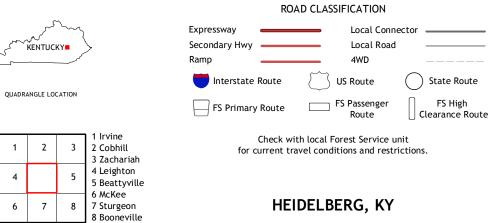
Wetlands......FWS National Wetlands Inventory 1977 - 2014



CONTOUR INTERVAL 20 FEET NORTH AMERICAN VERTICAL DATUM OF 1988

<sup>2</sup>51

This map was produced to conform with the National Geospatial Program US Topo Product Standard, 2011. A metadata file associated with this product is draft version 0.6.19



<sup>2</sup>55

<sup>2</sup>54

ADJOINING QUADRANGLES

2016