

> <u>10°2′</u> 178 MILS

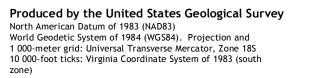
1° 42 ´ 30 MILS

UTM GRID AND 2016 MAGNETIC NORTH DECLINATION AT CENTER OF SHEET

> U.S. National Grid 100,000-m Square ID

> > ТG

Grid Zone Designation 185



This map is not a legal document. Boundaries may be generalized for this map scale. Private lands within government reservations may not be shown. Obtain permission before entering private lands.

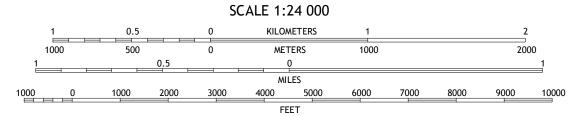
2**46**

37°22'30"

77°52'30"

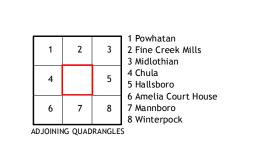
Imagery	NAIP, August 2014
Roads	U.S. Census Bureau, 2015 - 2016
Names	GNIS, 2016
Hydrography	National Hydrography Dataset, 2014
Contours	National Elevation Dataset, 2015
BoundariesMulti	ple sources; see metadata file 1972 - 2016

Wetlands......FWS National Wetlands Inventory 1977 - 2014



CONTOUR INTERVAL 10 FEET NORTH AMERICAN VERTICAL DATUM OF 1988

This map was produced to conform with the National Geospatial Program US Topo Product Standard, 2011. A metadata file associated with this product is draft version 0.6.19



VIRGINIA

QUADRANGLE LOCATION

²**5**4

 Expressway
 Local Connector

 Secondary Hwy
 Local Road

 Ramp
 4WD

 Interstate Route
 US Route
 State Route

CLAYVILLE, VA

2016

256000mE

²55



37°22'30"

77°45'