

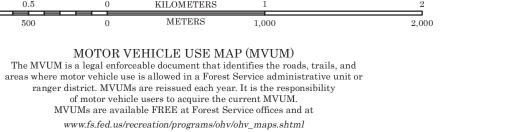


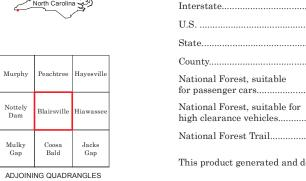
Obtain permission before entering private lands. USDA is an equal opportunity provider, This map product uses the most current data available in the USDA Forest Service cartographic database. Modifications, updates, and corrections may be made at any time. Print quality is determined by the output device used when producing a hardcopy product.



employer, and lender







Road, Dirt.... Road, Closed.... Trail..... Gate; Barrier.... Check with local Forest Service unit for current $travel\ conditions\ and\ restrictions$ This product generated and downloaded on 1/11/2023