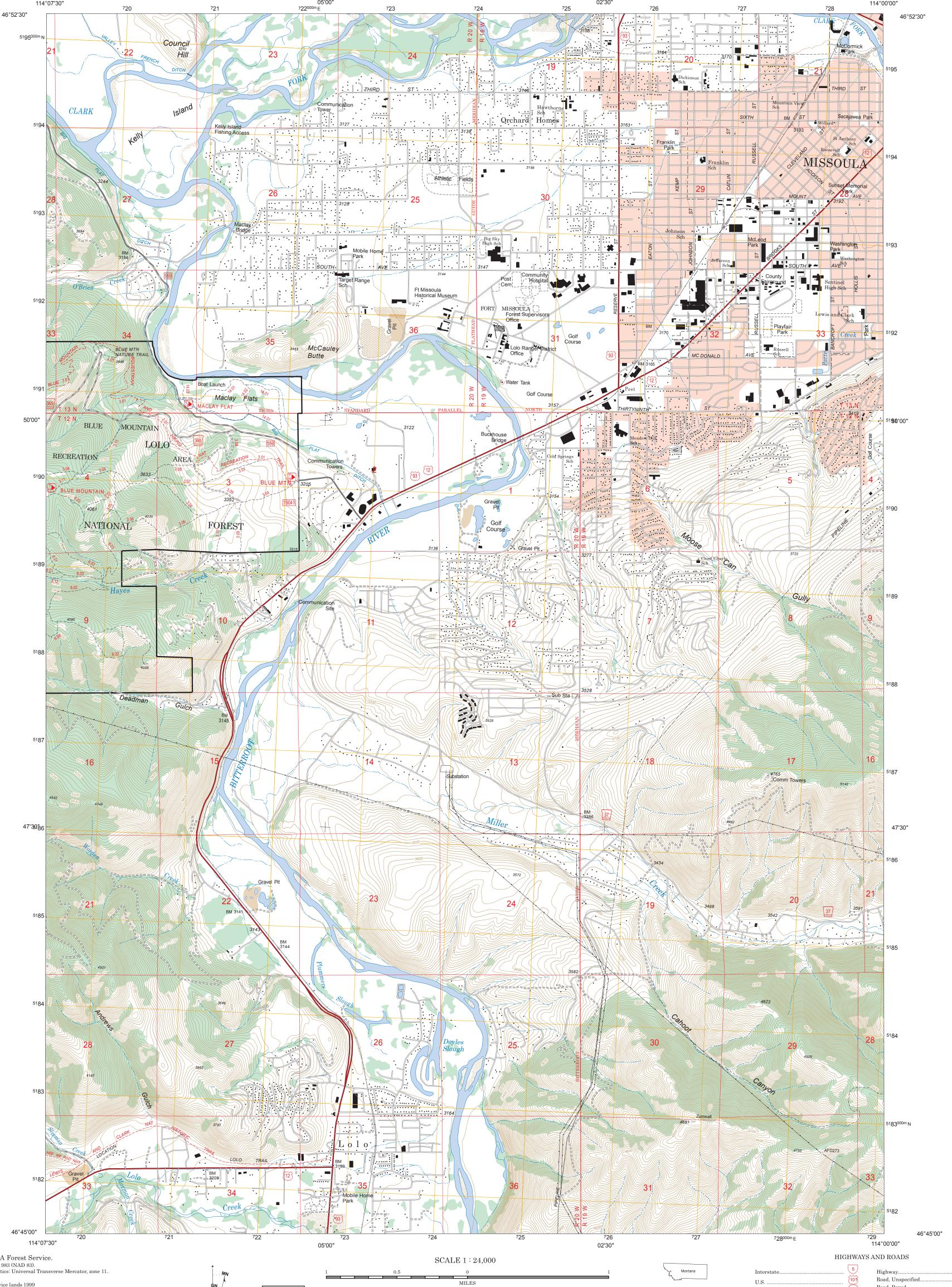
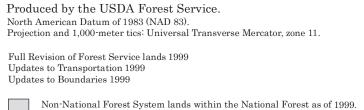
United States Forest Department of Service 7.5-MINUTE SERIES (TOPOGRAPHIC) Agriculture 114°07'30" 114°00'00"





This map product uses the most current data available in the USDA Forest Service cartographic

database. Modifications, updates, and corrections may be made at any time. Print quality

is determined by the output device used when producing a hardcopy product.

Obtain permission before entering private lands.

12°58′ 231 MILS 2°9′ 38 MILS Non-National Forest System lands within the Pational 2 of State reservations.

Inholdings may exist in other National or State reservations. This is not a legal document. Public lands are subject to change and leasing, and may have access restrictions. Not all roads and trails on this map are open to motor vehicle use. Check with appropriate officials and obtain appropriate regulatory maps and information. UTM GRID AND 2022 MAGNETIC NORTH


U.S. National Grid QM TS 114°W DECLINATION AT CENTER OF SHEET

USDA is an equal opportunity provider,

employer, and lender

4,000 5,000 6,000 FEET KILOMETERS METERS MOTOR VEHICLE USE MAP (MVUM)

The MVUM is a legal enforceable document that identifies the roads, trails, and areas where motor vehicle use is allowed in a Forest Service administrative unit or ranger district. MVUMs are reissued each year. It is the responsibility of motor vehicle users to acquire the current MVUM. MVUMs are available FREE at Forest Service offices and at www.fs.fed.us/recreation/programs/ohv/ohv_maps.shtml



Road, Paved... Road, Gravel... Road, Dirt.... Road, Closed.... Trail..... Gate; Barrier.... Check with local Forest Service unit for current travel conditions and restrictions