



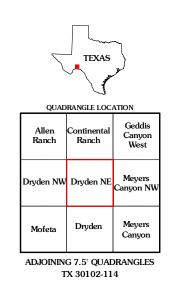
102°07'30"

Names..... Hydrography..... Contours.....



<u>1° 29′</u> 26 MILS





2000

9000 10000

102°00'



DRYDEN NE, TX 2010