



37096-A1-TM-100






Produced by the United States Geological Survey Compiled from USGS 1:24 000-scale topographic maps dated 1962-1979. Planimetry revised from aerial photographs

To place on the predicted North American Datum 1983, move the projection lines 1 meter south and 25 meters east There may be private inholdings within the boundaries of

NATIONAL GEODETIC VERTICAL DATUM OF 1929

THIS MAP COMPLIES WITH NATIONAL MAP ACCURACY STANDARDS



FOR SALE BY U. S. GEOLOGICAL SURVEY
DENVER, COLORADO 80225, OR RESTON, VIRGINIA 22092

• 155 Mine shaft; adit or cave; mine, quarry; gravel pit.....