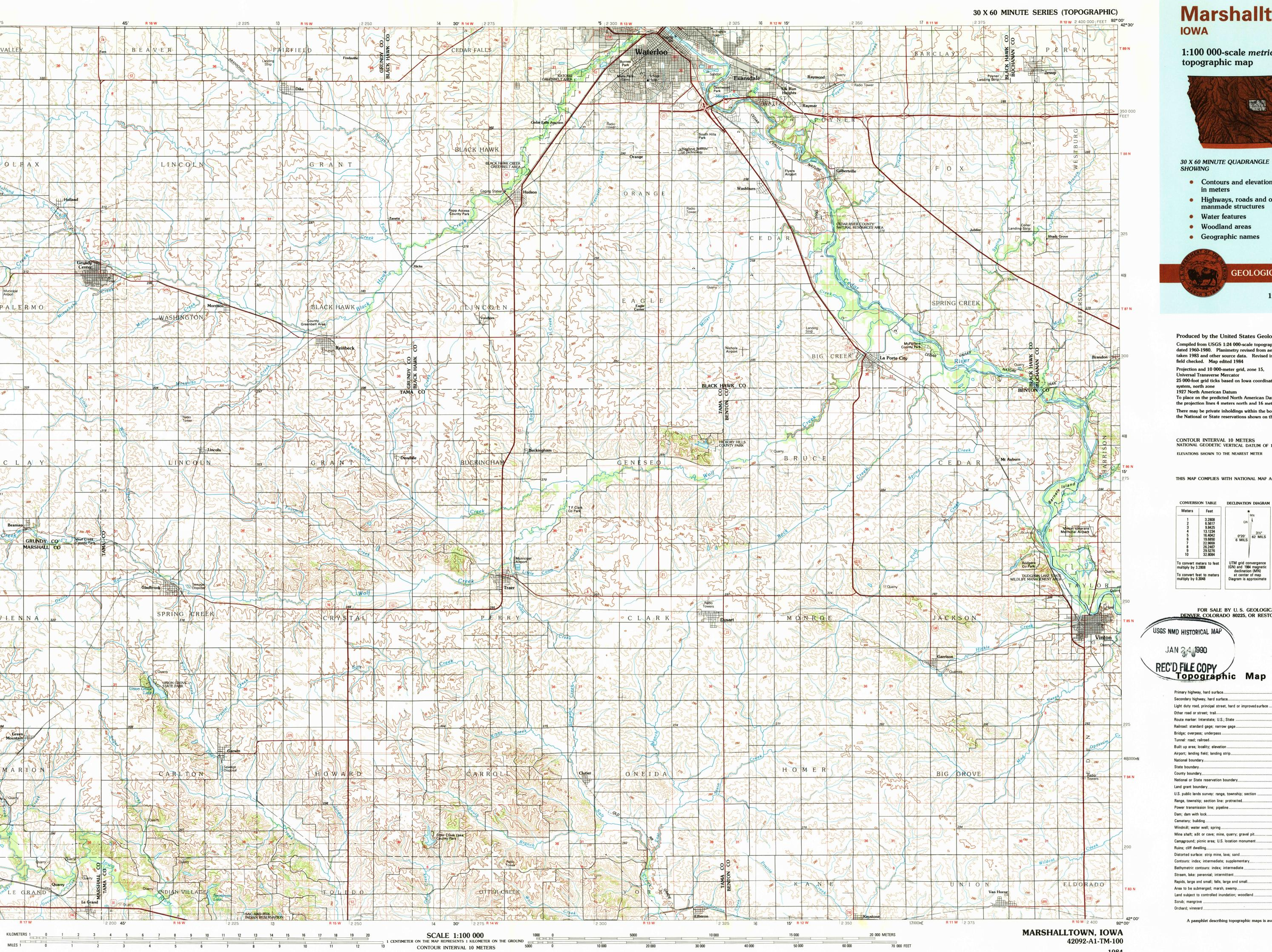





25	5	3 R 18	W		2 250	o sh	RN	54 30'	14 W 22	275				5 2 300	R 13 W	099		St Fram Hosp	2 325	
OC X	Landing		b Sr Zarr	Fredsville		SCK HAWK	· · · · · · · · · · · · · · · · · · ·	CEE	ARFALL	5	17 - 1 - 1 - 1 - 1 - 1 - 1 - 1 - 1 - 1 -				Byrnes Park	terloo				A Long
M Red and	2 C	Dike	206	2.2	8-00 A.M.	THE C	N	300	2 m	A CUR	3	GREENBELT			en Per			Deerw	Evans	
25	2 2 2						- Contraction		St Der			dar Ealls Junction		Radio			ANY NO			CEDAN
5	Solution of the second	res and	Ar	290 2	A A A		en al	S BI	YER HY	WK S					290 Orange		- Hawkeye (Lot Techno	South Hills Park Institute		( H)
L Prove	and a	m	GRA	T	35	4.5.7	2005			LACK HAWK C GREENBELT 58	REEK AREA	200 22			Crange	275	12 20 12 20	200	258	
422	2 A	Show	S S S S S S S S S S S S S S S S S S S	E C	280	the second		Popp Ac County	AR S	g Station	Hudson		and a start		ORA	NGE	Radio	stores of	Washb	urn
\$-	TEN		297 Contraction		Creek	Zaneta 36		County			-300 J		31						2-31	C
~~~		2300-2	52.25		100	The second secon	6 Hicks	S-1	276				6 5	294	Contraction of the second		re ×		6	258
	301	Miss .	Sold Start	A Contraction	283	50/	12	2 Ch		2 m			2-2	N.	Sold Strand	2802		Quarty		X
~~~~~~~~~~~~~~~~~~~~~~~~~~~~~~~~~~~~~~~		300	BLACK County enbelt Area	HAWK	Black	Sel.		2 Sh	LIN CO		~~~~~~~~~~~~~~~~~~~~~~~~~~~~~~~~~~~~~~	2005	The second	2 m	E A G Eagle Center	E E		S. M. J.		Mr. W
2 M M S				Reinbeck		5 300 5	00	S S		Pro	305		2 ~ ~ ~ ~ ~ ~ ~ ~ ~ ~ ~ ~ ~ ~ ~ ~ ~ ~ ~					A CAR	Nichols Airport	S IL
1 M al	L Creek		2 th	2 - Ch		36 OC	A		S Trans		3.37	22 22 22 22 22 22 22 22 22 22 22 22 22	X 31	- Stor	Por co	290		38	31 300 2	285
1	297			1 Store	236	TAM						200	NS S		Star	22	Real Provide States	5 3	AWK CO	and the
et .	and and		2 Col		200, SOU	So Sh	222	AN C	22 Ser	33	CO CO				and the		and a	A A A	BENTON	2 mg
o N Smi	323		C. R.	A Shud	and and	Dinse	ale N		SUGHUNC	153	Buc	kingham			GENES	269 5 E O		Hit	CKORY HILLS	260
20	North Color					100 - 100 -				2000		270	the second		° 270		A Contraction	welt	2 Querry	NNA
200 - CO	300					and the second		and a second	Creek			2 m	T F Clark Co Part							5
S. S.	31					236	ar			Strange -		30	5816	2005	m	A Contraction of the second se	2 mars	38	300	151 000
No Co	A CONTRACTOR				Creet Co						Municipal Airport		5:35			S ES		and	Star Star	y Rall
25				L'And	Wolf		Con the second s	280	reek	S Pro	er	2 Contraction	all	27			Star Star	Radio Towers	29	
		Sold Start	C C F				2300	1 Cont	NP		oon oon		A Starting	A ST	°CL	ARK				
1232	100 C		the second		non	2 2 AM	23/25	and and a	and and a		122		13 cm	5 2 A 2 V		and the		and 2	233	1 22 %
	31	and a second	An the			Contraction of the second	AT CA	Creek N (300)		and the second		2 36° 2	Parta P	the set				36	31	N M N
2	56	1000	all all	2000 - 200 -		12	le v				100 C				2 280				and the second	
	312	1229 rr		200			A Contraction	304 S		Kibbe	reek	A 275		and the second		Hance L			280	Arra h
2032		200	S S S	A RA		12 L	225		CA) R F			00	270 Clutier		ONE					Cree
20				300-	Ares.													260	a series	Strand Strand
			ase ase		China	and in	Store Store	135		A CONTRACTOR				Salt - Qu		Res and a second		Contra Co	223	195m
	36					8		Otter Crieek Laki			Branch	36	31 270		282	R. C.	A Contraction of the second seco	2	31	~~~~~~~~~~~~~~~~~~~~~~~~~~~~~~~~~~~~~~
22000							6 toat	300		20,5%						A C C C C C C C C C C C C C C C C C C C			BENTON	80
AC	THE HOX					to the second		AS 10					Ceek C		YO	C. A. C. A.		Front	B	in stan
NDIA	AND FOX NRESERVATI 53	15 16		15 W 2 25	20		54	30'	2 275 R	14 W	A . 2 C		- Lut	2 300	5000	13 W		10 000	325	56



30 X 60 MINUTE QUADRANGLE SHOWING Contours and elevation

in meters • Highways, roads and manmade structures

- Water features
- Woodland areas • Geographic names



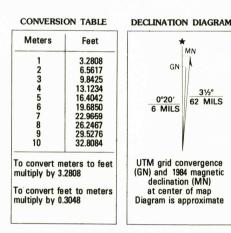
Produced by the United States Geole Compiled from USGS 1:24 000-scale topogra dated 1960-1980. Planimetry revised from a taken 1983 and other source data. Revised field checked. Map edited 1984

Projection and 10 000-meter grid, zone 15, Universal Transverse Mercator 25 000-foot grid ticks based on Iowa coordina system, north zone

1927 North American Datum To place on the predicted North American D the projection lines 4 meters north and 16 me There may be private inholdings within the b the National or State reservations shown on

CONTOUR INTERVAL 10 METERS NATIONAL GEODETIC VERTICAL DATUM OF ELEVATIONS SHOWN TO THE NEAREST METER

THIS MAP COMPLIES WITH NATIONAL MAP



## FOR SALE BY U.S. GEOLOGIC DENVER, COLORADO 80225, OR REST

## JAN 34 1990

REC'D FILE COPY Topographic Map

Primary highway, hard surface..... Secondary highway, hard surface..... Light duty road, principal street, hard or improved surface . Other road or street; trail..... Route marker: Interstate; U.S.; State ..... Railroad: standard gage; narrow gage..... Bridge; overpass; underpass ..... Tunnel: road; railroad..... Built up area; locality; elevation ..... Airport; landing field; landing strip..... National boundary..... State boundary..... County boundary..... National or State reservation boundary..... Land grant boundary..... U.S. public lands survey: range, township; section ..... Range, township; section line: protracted..... Power transmission line; pipeline ..... Dam; dam with lock...... Cemetery; building...... Windmill; water well; spring..... Mine shaft; adit or cave; mine, quarry; gravel pit..... Campground; picnic area; U.S. location monument ..... Ruins; cliff dwelling..... Distorted surface: strip mine, lava; sand ..... Contours: index; intermediate; supplementary..... Bathymetric contours: index; intermediate ..... Stream, lake: perennial; intermittent...... Rapids, large and small; falls, large and small..... Area to be submerged; marsh, swamp..... Land subject to controlled inundation; woodland..... Scrub; mangrove ..... Orchard; vineyard .....

A pamphlet describing topographic maps is a

1984

	C		Л		n	
c	•					
2	5					
AT AN ALA			Y			
	P	7				
n	5					
ot	he	er				
1						
C	<b>A</b>		s	JR	VE	EY
19	984	ŀ				
pł er	nic ial	map	os togr	vey aphs	•	
		latio	on n	IOL		
ate		198	3. п	nove		
		east		love		
	ers	ries nap				
	ers o nda					
thi	ers o nda					
thi	nda is n					
19	ers ( nda is n 929	ар	Y S	TAN	DAR	DS
19 AC	ers o nda is n 929	RAC	OINI	NG M		
19 AC	ers of nda is m	RAC		NG M	IAPS	
19 AC	ers of nda is n of the second	ADJ ADJ 1 4 6 Var Oel	OINI	NG M 2 7	IAPS 3 5	
19 AC	229 CCU	ADJ RAC ADJ 1 4 6 6 Var Oel Am Ana Des Grit	OINI a Fa verly wein es mos Moi nnell	NG M 2 7 Ills ines	IAPS 3 5	
19 AC	229 CCU	ADJ ADJ 1 4 6 Iow Wat Oel Am Ana Des	OINI a Fa verly wein es mos Moi nnell	NG M 2 7 Ills ines	IAPS 3 5	
	229 CCU	ADJ ADJ 1 4 6 6 6 6 6 6 6 7 1 0 8 0 8 0 8 0 8 0 8 0 8 1 8 9 8 9 8 9 8 9 8 9 8 9 8 9 8 9 8 9	OINI a Fa verly wein mosi moll a Cit	NG M 2 7 Alls aa ines ty	1APS 3 5 8	
	229 CCU	ADJ ADJ 1 4 6 6 6 6 6 6 6 7 1 0 8 0 8 0 8 0 8 0 8 0 8 1 8 9 8 9 8 9 8 9 8 9 8 9 8 9 8 9 8 9	OINI a Fa verly wein mosi moll a Cit	NG M 2 7 1 1 1 1 1 1 1 1 1 1 1 1 1 1 1 1 1 1	1APS 3 5 8	
	229 CCU	ADJ ADJ 1 4 6 6 6 6 6 6 6 7 1 0 8 0 8 0 8 0 8 0 8 0 8 1 8 9 8 9 8 9 8 9 8 9 8 9 8 9 8 9 8 9	OINI a Fa verly wein mosi moll a Cit	NG M 2 7 1 1 1 1 1 1 1 1 1 1 1 1 1 1 1 1 1 1	1APS 3 5 8	
	229 CCU	ADJ 1 4 6 6 6 6 6 7 1 8 9 8 9 8 9 8 9 8 9 8 9 8 9 8 9 8 9 8	OINI a Fa ywein es ymos a Cit	NG M 2 7 1 1 1 1 1 1 1 1 1 1 1 1 1 1 1 1 1 1	1APS 3 5 8	2
	229 CCU	ADJ 1 4 6 6 6 6 6 7 1 8 9 8 9 8 9 8 9 8 9 8 9 8 9 8 9 8 9 8	OINI a Fa ywein es ymos a Cit	NG M 2 7 1lls ty Y IA 2	1APS 3 5 8	2
	229 CCU	ADJ 1 4 6 6 6 6 6 7 1 8 9 8 9 8 9 8 9 8 9 8 9 8 9 8 9 8 9 8	OINI a Fa ywein es ymos a Cit	NG M 2 7 1lls ty Y IA 2	1APS 3 5 8	2
	229 CCU	ADJ 1 4 6 6 6 6 6 7 1 8 9 8 9 8 9 8 9 8 9 8 9 8 9 8 9 8 9 8	OINI a Fa ywein es ymos a Cit	NG M 2 7 1lls ty Y IA 2	1APS 3 5 8	2
	229 CCU	ADJ ADJ 1 4 6 Iow Wae Ann Ana Dess Grin Iow SUR VIRC	OINI a Fa ywein es ymos a Cit	NG M 2 7 1lls ty Y IA 2	1APS 3 5 8	22
	229 CCU	ADJ ADJ 1 4 6 Iow Wae Ann Ana Dess Grin Iow SUR VIRC	OINI a Fa weenly wein es unoss Moi nnell a Cit	NG M 2 7 1lls ty Y IA 2		22
	229 CCU	ADJ ADJ 1 4 6 Iow Wae Ann Ana Dess Grin Iow SUR VIRC	OINI a Fa weenly wein es unoss Moi nnell a Cit	NG M 2 7 1lls ty Y IA 2		22
	229 CCU	ADJ ADJ 1 4 6 Iow Wae Ann Ana Dess Grin Iow SUR VIRC	OINI a Fa weenly wein es unoss Moi nnell a Cit	NG M 2 7 1lls ty Y IA 2		22
	229 CCU	ADJ 1 4 6 Iow Wat Des Grit Iow SUR VIR VIR VIR VIR VIR	OINI a Fa weenly wein es unoss Moi nnell a Cit	NG M 2 7 1lls ty Y IA 2		22
	229 CU 1233456778	ADJ 1 4 6 Iow Wat Des Grit Iow SUR VIR VIR VIR VIR VIR	OINI a Faverly wein es Moi nnell a Cit	NG M 2 7 1lls ty Y IA 2		22
	229 CU 12345678 LN, V	ADJ 1 4 6 Iow Wat Des Grit Iow SUR VIR VIR VIR VIR VIR	OINI a Faverly wein es Moi nnell a Cit	NG M 2 7 Ills Y Y A 2 V Y X		
	229 CU 12345678 LN, V	ADJ 1 4 6 Iow Wat Des Grit Iow SUR VIR VIR VIR VIR VIR	OINI a Faverly wein es Moi nnell a Cit	NG M 2 7 Ills Y Y A 2 V Y X		
	229 CU 12345 678 L N, N S L N, N L N	ADJ 1 4 6 Iow Wat Des Grit Iow SUR VIR VIR VIR VIR VIR	oINI a Faverly wein es moli a Cit SIN	NG M 2 7 Ills Y Y A 2 V Y X		