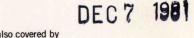
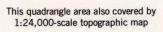


Projection: Tennessee coordinate system (Lambert conformal conic) 10,000-foot grid ticks based on Tennessee coordinate system, Kentucky coordinate system, south zone and Virginia coordinate system, south zone 1000-meter Universal Transverse Mercator grid, zone 17. 1927 North American Datum

To place on the predicted North American Datum 1983 move the projection lines to position shown by dashed corner ticks

Photoimagery rectified by automatic correlation

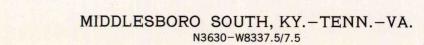




UTM GRID AND 1976 MAGNETIC NORTH DECLINATION AT CENTER OF SHEET

2° 36 MILS 1°36' 28 MILS

THIS MAP COMPLIES WITH NATIONAL MAP ACCURACY STANDARDS FOR SALE BY U.S. GEOLOGICAL SURVEY, RESTON, VIRGINIA 22092 AND VIRGINIA DIVISION OF MINERAL RESOURCES, CHARLOTTESVILLE, VIRGINIA 22903



TENNESSEE

QUADRANGLE LOCATION



DMA 4257 II SW-SERIES VO41

400