



1:100 000-scale metric topographic map of Radford VIRGINIA—WEST VIRGINIA



30 X 60 MINUTE QUADRANGLE SHOWING

- Contours and elevations
- in meters
- Highways, roads and other manmade structures
- Water features
- Water featuresWoodland areas
- Geographic names



Produced by the United States Geological Survey
Compiled from USGS 1:24 000-scale topographic maps dated
1963–1978. Planimetry revised from aerial photographs taken
1976 and 1977 and other source data. Revised information not
field checked. Map edited 1982


Projection and 10 000-meter grid, zone 17: Universal Transverse Mercator 25 000-foot grid ticks based on Virginia coordinate system, south zone and West Virginia coordinate system, south zone 1927 North American Datum

To place on the predicted North American Datum 1983 move the projection lines 9 meters south and 18 meters west

There may be private inholdings within the boundaries of the National or State reservations shown on this map

CONTOUR INTERVAL 50 METERS
NATIONAL GEODETIC VERTICAL DATUM OF 1929
ELEVATIONS SHOWN TO THE NEAREST METER

THIS MAP COMPLIES WITH NATIONAL MAP ACCURACY STANDARDS





/ graphic Map Symbols

Primary highway, hard surface	
Secondary highway, hard surface	
Light duty road, principal street, hard or improved surface $\ldots \ldots$	
Other road or street; trail	
Route marker: Interstate; U. S.; State	
Railroad: standard gage; narrow gage	
Bridge; overpass; underpass	
Tunnel: road; railroad	
Built up area; locality; elevation	• 155
Airport; landing field; landing strip	
National boundary	
State boundary	
County boundary	
National or State reservation boundary	
Land grant boundary	
U. S. public lands survey: range, township; section	
Range, township; section line: protracted	
Power transmission line; pipeline	Papagagapagaga Pagagagagagagagaga
Dam; dam with lock	
Cemetery; building	
Windmill; water well; spring	ž o ~:
Mine shaft; adit or cave; mine, quarry; gravel pit	
Campground; picnic area; U. S. location monument	X *
Ruins; cliff dwelling	
Distorted surface: strip mine, lava; sand	
Contours: index; intermediate; supplementary	
Bathymetric contours: index; intermediate	
Stream, lake: perennial; intermittent	
Rapids, large and small; falls, large and small	D+ D+
Area to be submerged; marsh, swamp	Aut.
Land subject to controlled inundation; woodland	AND
Scrub; mangrove	A Third Control

A pamphlet describing topographic maps is available on re-

FOR SALE BY U.S. GEOLOGICAL SURVEY DENVER, COLORADO 80225, OR RESTON, VIRGINIA 22092