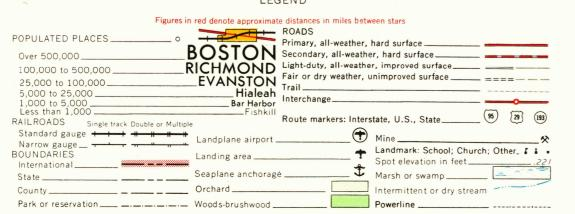
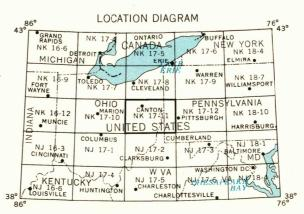


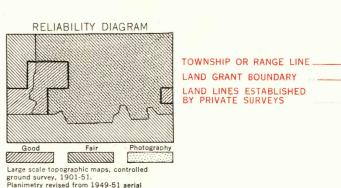
10,000-meter Universal Transverse Mercator grid ticks, zone 17, shown in blue Location of geodetic control established by government agencies is shown on corresponding 1:250,000-scale Geodetic Control Diagram



1965 MAGNETIC DECLINATION FROM TRUE NORTH FOR THIS SHEET VARIES FROM 3 $^\circ$ (50 Mils) WESTERLY FOR THE CENTER OF THE WEST EDGE TO 5 $^\circ$ (90 Mils) WESTERLY FOR THE CENTER OF THE EAST EDGE. FOR SALE BY U.S. GEOLOGICAL SURVEY, WASHINGTON, D.C. 20242

TRANSVERSE MERCATOR PROJECTION





19 20 21 22 23 24 30 29 28 27 26 25 31 32 33 34 35 36

CANTON, OHIO; PA.; W. VA. 1957 REVISED 1969