
Harrisburg PENNSYLVANIA


1:100 000-scale planimetric map



40076-A1-PL-100

30 X 60 MINUTE QUADRANGLE SHOWING

- Elevations in meters
- Highways, roads and other manmade structures
- Water features
- Woodland areas
- Geographic names

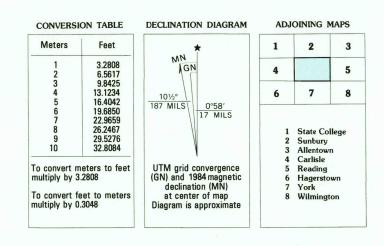


Produced by the United States Geological Survey
Compiled from USGS 1:24 000-scale topographic maps dated
1972–1978. Planimetry revised from aerial photographs taken
1983 and other source data. Revised information not field
checked. Map edited 1984

Projection and 10 000-meter grid, zone 18: Universal Transverse Mercator. 25 000-foot grid ticks based on Pennsylvania coordinate system, south zone. 1927 North American Datum To place on the predicted North American Datum 1983 move the projection lines 6 meters south and 28 meters west There may be private inholdings within the boundaries of the National or State reservations shown on this map

NATIONAL GEODETIC VERTICAL DATUM OF 1929 ELEVATIONS SHOWN TO THE NEAREST METER

THIS MAP COMPLIES WITH NATIONAL MAP ACCURACY STANDARDS



FOR SALE BY U. S. GEOLOGICAL SURVEY RESTON, VIRGINIA 22092

## Topographic Map Symbols

ary nignway, nard surface	
ndary highway, hard surface	
duty road, principal street, hard or improved surface $\ldots \ldots$	
r road or street; trail	
e marker: Interstate; U. S.; State	
oad: standard gage; narrow gage	
e; overpass; underpass	<del></del>
el: road; railroad	
up area; locality; elevation	• 155
ort; landing field; landing strip	
onal boundary	
boundary	
ty boundary	
onal or State reservation boundary	_ · · · _
grant boundary	Market A. F. Spectrosphere f. E. Market-Market-Market-Printer
public lands survey: range, township; section	
e, township; section line: protracted	
er transmission line; pipeline	Production of the second second
dam with lock	
etery; building	±=: . <b>-</b>
mill; water well; spring	ž 0 0~
shaft; adit or cave; mine, quarry; gravel pit	
pground; picnic area; U. S. location monument	× •
s; cliff dwelling	
orted surface: strip mine, lava; sand	
ours: index; intermediate; supplementary	
ymetric contours: index; intermediate	
am, lake: perennial; intermittent	
ds, large and small; falls, large and small	# D+
to be submerged; marsh, swamp	
subject to controlled inundation; woodland	Service Servic
b; mangrove	A STATE OF THE STA
ard; vineyard	99999999 Hamman

A pamphlet describing topographic maps is available on request DEC 1 2 1985