


APPROXIMATE MEAN


DECLINATION, 1942

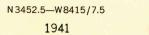


Contour interval 40 feet

Datum is mean sea level

FOR SALE BY U. S. GEOLOGICAL SURVEY, WASHINGTON 25, D. C. TENNESSEE DIVISION OF GEOLOGY, NASHVILLE, TENN. AND U. S. TENNESSEE VALLEY AUTHORITY, CHATTANOOGA OR KNOXVILLE, TENN. A FOLDER DESCRIBING TOPOGRAPHIC MAPS AND SYMBOLS IS AVAILABLE ON REQUEST





OCT 1 2 1956

1125