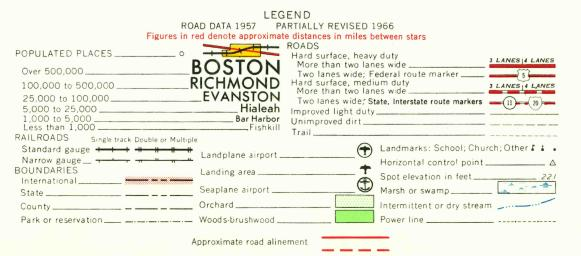
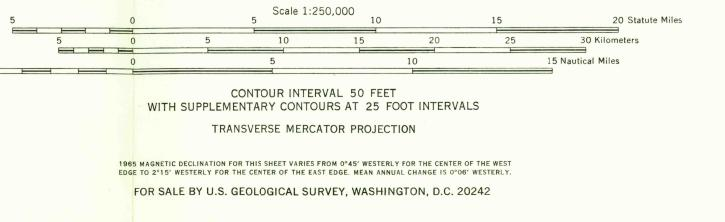
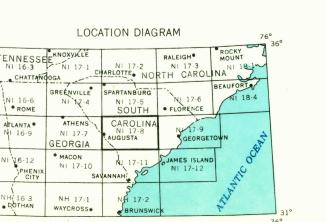



Prepared by the Army Map Service (HYND), Corps of Engineers, U.S. Army, Washington, D.C. Compiled in 1957 by photogrammetric methods and from AMS quadrangles, 1:25,000 and 1:50,000, 1918-43. Planimetric detail revised by photo-planimetric methods. Horizontal and vertical control by USGS, USC&GS and TVA. Map field checked 1957. Limited revision by U.S. Geological Survey 1966.

100,000-foot grids based on South Carolina coordinate system, south and north zones, and Georgia coordinate system, east zone 10,000-meter Universal Transverse Mercator grid ticks, zone 17, shown in blue














AUGUSTA, GEORGIA, SOUTH CAROLINA 1957 LIMITED REVISION 1966