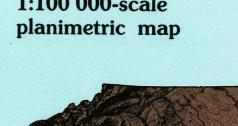



Gastonia NORTH CAROLINA-



- Elevations in meters
- Highways, roads and other manmade structures
- Water features
- Geographic names



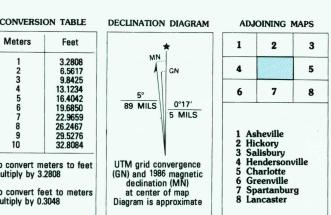
Produced by the United States Geological Survey

Compiled from USGS 1:24 000-scale topographic maps dated 1947–1983. Planimetry revised from aerial photographs taken 1983–84 and other source data Revised information not field checked Map edited 1986 Projection and 10 000-meter grid, zone 17
Universal Transverse Mercator
25 000-foot grid ticks based on North Carolina coordinate system, and South Carolina coordinate system, north zone
1927 North American Datum
To place on the predicted North American Datum 1983 move the projection lines 10 meters south and 16 meters west

There may be private inholdings within the boundaries of the National or State reservations shown on this map

ELEVATIONS SHOWN TO THE NEAREST METER

THIS MAP COMPLIES WITH NATIONAL MAP ACCURACY STANDARDS



FOR SALE BY U. S. GEOLOGICAL SURVEY, DENVER, COLORADO 80225

A pamphlet describing topographic maps is available on request