


1:100 000-scale metric topographic map of


Capulin Mountain NEW MEXICO-COLORADO-OKLAHOMA-TEXAS



30 X 60 MINUTE QUADRANGLE SHOWING

- Contours and elevations
- in meters Highways, roads and other
- manmade structures
- Water features
- Woodland areas






Produced by the United States Geological Survey Compiled from USGS1:24 000-scale topographic maps dated 1972-1973. Partially revised from aerial photographs taken 1979 and other source data Revised information not field checked Map edited 1982

Projection and  $10\,000$ -meter grid, zone  $13\,$ Universal Transverse Mercator 25 000-foot grid ticks based on New Mexico coordinate system, east zone. 1927 North American datum To place on the predicted North American Datum 1983 move the projection lines 1 meter north and 44 meters east There may be private inholdings within the boundaries of the National or State reservations shown on this map

**CONTOUR INTERVAL 20 METERS** NATIONAL GEODETIC VERTICAL DATUM OF 1929

THIS MAP COMPLIES WITH NATIONAL MAP ACCURACY STANDARDS

FOR SALE BY U.S. GEOLOGICAL SURVEY, P.O. BOX 25286, DENVER, COLORADO, 80225





Route marker: Interstate; U. S.; State.... Windmill; water well; spring.... Mine shaft; adit or cave; mine, quarry; gravel pit ...

A pamphlet describing topographic maps is available on request