

## **Townsend MONTANA**


46111-A1-TM-100

1:100 000-scale metric topographic map



30 X 60 MINUTE QUADRANGLE SHOWING

- Contours and elevations in meters
- Highways, roads and other manmade structures
- Water features
- Woodland areas
- Geographic names



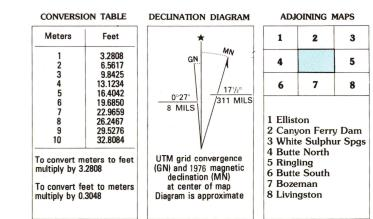
1976 PHOTOINSPECTED 1991

Produced by the United States Geological Survey Compiled from USGS 1:24 000- and 1:62 500-scale topographic maps dated 1949-1971. Planimetry revised from aerial photographs taken 1972 and other source data. Revised information not field checked. Map edited 1976 North American Datum of 1927 (NAD 27). Projection and 10 000-meter grid: Universal Transverse Mercator, zone 12 25 000-foot ticks: Montana coordinate system, south zone The values of the shift between NAD 27 and North American Datum of 1983 (NAD 83) for 7.5-minute intersections are obtainable from National Geodetic Survey NADCON software There may be private inholdings within the boundaries of the National or State reservations shown on this map


**CONTOUR INTERVAL 50 METERS** NATIONAL GEODETIC VERTICAL DATUM OF 1929 ELEVATIONS SHOWN TO THE NEAREST METER

Map photoinspected using 1991 photographs
No major culture or drainage changes found

THIS MAP COMPLIES WITH NATIONAL MAP ACCURACY STANDARDS



FOR SALE BY U. S. GEOLOGICAL SURVEY, DENVER, COLORADO 80225 OR RESTON, VIRGINIA 22092



## Topographic Map Symbols

Primary highway, hard surface	Photo Charles	
Secondary highway, hard surface		
Light duty road, principal street, hard or improved surface		
Other road or street; trail		
Route marker: Interstate; U. S.; State	$\bigcirc$	$\mathcal{I}$
Railroad: standard gage; narrow gage		
Bridge; overpass; underpass	<del>-)                                    </del>	<del></del>  -
Tunnel: road; railroad	<del></del>	<del></del>
Built up area; locality; elevation		• 155
Airport; landing field; landing strip	magalina _	<del>_</del>
National boundary		
State boundary		
County boundary		
National or State reservation boundary	- · ·	
Land grant boundary		
U. S. public lands survey: range, township; section		
Range, township; section line: protracted		
Power transmission line; pipeline		
Dam; dam with lock		0
Cemetery; building	[====]	. 🚚
Windmill; water well; spring	<b>č</b> 0	· ·
Mine shaft; adit or cave; mine, quarry; gravel pit	<b>□</b> →	× ×
Campground; picnic area; U. S. location monument	×	•
Ruins; cliff dwelling	ij	4
Distorted surface: strip mine, lava; sand		
Contours: index; intermediate; supplementary		
Bathymetric contours: index; intermediate		_
Stream, lake: perennial; intermittent		
Rapids, large and small; falls, large and small		
Area to be submerged; marsh, swamp		عالد عالد
Land subject to controlled inundation; woodland	to take the property over the transition of the property of th	
Scrub; mangrove		"禁护"
Orchard; vineyard		

A pamphlet describing topographic maps is available on request