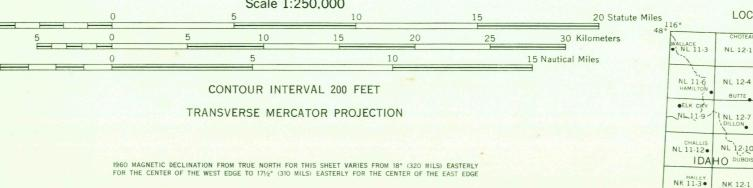



Commission. Field annotated, 1958. 100,000-foot grid based on Montana coordinate system, south zone


10,000-meter Universal Transverse Mercator grid ticks, zone 12, shown in blue





FOR SALE BY U.S. GEOLOGICAL SURVEY, DENVER 25, COLORADO OR WASHINGTON 25, D.C.





Topographic Division FEB 3 1965

BOZEMAN, MONTANA; WYOMING

USG**S**

Historical File