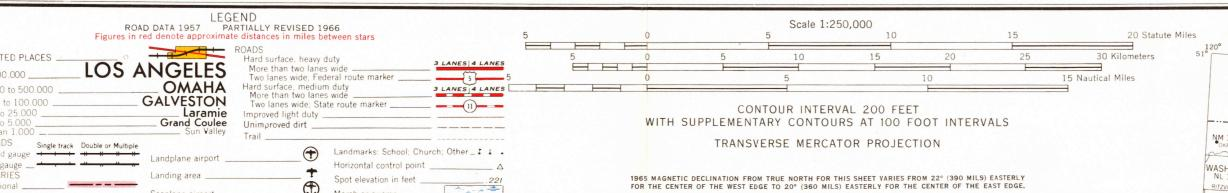


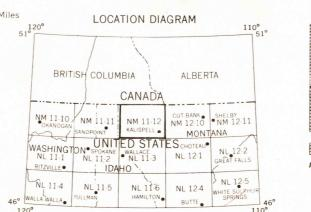
FOR SALE BY U.S. GEOLOGICAL SURVEY, DENVER, COLORADO 80225, OR WASHINGTON, D.C. 20242


100,000-foot grids based on Montana coordinate system, north zone




Intermittent or dry stream ----

Park or reservation ______ Woods-brushwood __







USGS

Historical File

U.S.G.S.

KALISPELL, MONT., U.S.; B.C. ALTA., CAN.

LIMITED REVISION 1966