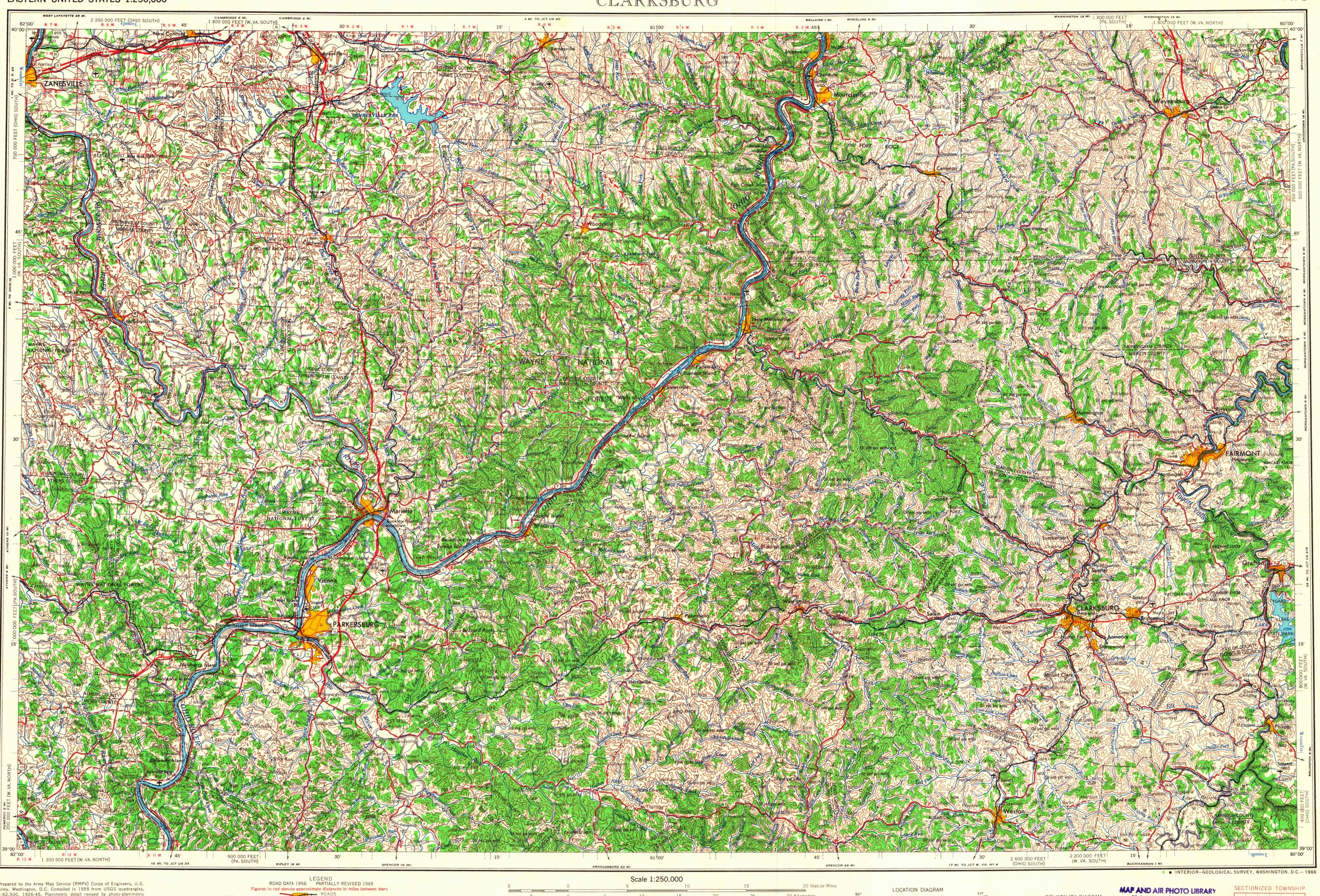
## EASTERN UNITED STATES 1:250,000




Prepared by the Army Map Service (RMPV) Corps of Engineers, U.S. Army, Washington, D.C. Compiled in 1955 from USGS quadrangles, 1:62,500, 1926-45. Planimetric detail revised by photo-planimetric methods. Road, railroad and aeronautical data verified by State Author-ities. Control by USGS. Map field checked 1956. Limited revision by U.S. Geological Survey 1965.


100,000-foot grids based on West Virginia coordinate system, north and south zones, Ohio coordinate system, south zone, and Pennsylvania coordinate system, south zone. 10,000-meter Universal Transverse Mercator grid ticks, zone 17, shown in blue.

POPULATED PLACES \_\_\_\_ Over 500,000 \_\_\_\_ 100,000 to 500,000 \_\_\_ Narrow gauge \_\_\_\_\_ Harrow \_\_\_\_\_ Landplane airport \_\_\_\_\_ Landing area \_ \_\_\_\_ International State \_\_\_\_\_ Seaplane airport \_\_\_\_

County \_\_\_\_\_\_ Seaplane anchorage \_\_\_\_\_

Park or reservation \_\_\_\_\_\_ Woods-brushwood \_\_\_\_





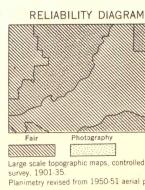
Landmarks: School; Church; Other I I . rizontal control point. ot elevation in feet\_ Marsh or swamp \_\_\_\_\_ Intermittent or dry stream -----

Approximate road alinement

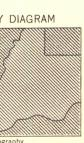
				Scale 1:2	50,000			
5		0		5	10		15	20 Statute Miles
	5	0	5	10	15	20	25	30 Kilometers
5		0		5	_	10		15 Nautical Miles
			co	NTOUR INTER	VAL 200 FEE	т		
			TRANS	VERSE MERCA	TOR PROJEC	CTION		
				OM TRUE NORTH FOR T				

FOR SALE BY U.S. GEOLOGICAL SURVEY, WASHINGTON, D.C. 20242

		LOCA	TION DIAC	GRAM		
50	36°				77	12°
	MICHIGAN	CANADA	LAKE ER	E WARREN		-
	NK 169	NK 17-7	CLEVELAND	NK 17-9	NK 18-7	
	. FORT WAT	NE	NK 17-8		WILLIAMSPORT	
		OHIO	CANTON	PENNSY	LVANIA	
	NK 16 12	MARION	NK 17.T1	NK 17-12	NK 18-10	
	ANNOIS	NK 17-10	2	PITTSBURGH	HARRISBURG	
1	AIC	COLUMBUS U	NITED STAT	S CUMBERLAND		
	Z NJ 16.3	NJ 17-1	NJ.17-2	NJ.17-3	NJ 18-1	
	LCINC	INNATI	CLARKSBURG .	MAR	PLAND	
		i	WEST VIR	GINIA WASHING	TON D C	
ł	NJ 16-6	NJ 17-4	NJ 17-5	1.NJ 17-6	NJ 18-4	
L	COUISVILLE	HUNTINGTON	CHARLESTON	CHE	SAPEAKE	
ſ	WINCHESTER		çi	ARLOTTESVILLE	RICHMOND	
	NJ 16-9	NJ 17-7	NJ 17-8	NJ 17-9	NJ 18.7	1.
	KENTUCKY	JENKINS	BLUEFIELD	. ROANOKE VIE	GINIA 35	370







University of Wisconsin
TOWNSHIP OR RANGE LINE
LAND GRANT BOUNDARY
LAND LINES ESTABLISHED BY PRIVATE SURVEYS

SEC	TION	IZEI	о тс	WNS	SHIP
6	5	4	3	2	1
7	8	9	10	11	12
18	17	16	15	14	13
19	20	21	22	23	24
30	29	28	27	26	25
31	32	33	34	35	36



Large scale topographic maps, controlled ground survey, 1901-35. Planimetry revised from 1950-51 aerial photography.

CLARKSBURG, WEST VIRGINIA; OHIO; PA. 1956 LIMITED REVISION 1965 0006-9/2 000-1956