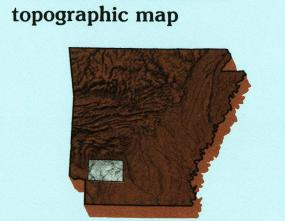


Hope ARKANSAS

1:100 000-scale *metric*




33093-E1-TM-100

30 X 60 MINUTE QUADRANGLE

- SHOWING
- in meters

Contours and elevations

- Highways, roads and other manmade structures
- Water features
- Woodland areas
- Geographic names



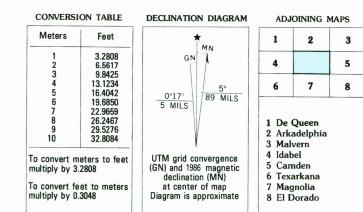
Produced by the United States Geological Survey Compiled from USGS 1:24 000-scale topographic maps dated 1950-1978. Planimetry revised from aerial photographs taken 1983 and other source data. Revised information not field checked. Map edited 1986 Projection and 10 000-meter grid, zone 15,

Universal Transverse Mercator 25 000-foot grid ticks based on Arkansas coordinate system, south zone 1927 North American Datum To place on the predicted North American Datum 1983, move

the projection lines 9 meters south and 17 meters east There may be private inholdings within the boundaries of the National or State reservations shown on this map

CONTOUR INTERVAL 10 METERS
SUPPLEMENTARY CONTOUR INTERVAL 5 METERS NATIONAL GEODETIC VERTICAL DATUM OF 1929 ELEVATIONS SHOWN TO THE NEAREST METER

THIS MAP COMPLIES WITH NATIONAL MAP ACCURACY STANDARDS



FOR SALE BY U. S. GEOLOGICAL SURVEY
DENVER, COLORADO 80225, OR RESTON, VIRGINIA 22092
USGS NMD HISTORICAL MAD



Route marker: Interstate; U.S.; State Bridge; overpass; underpass...... Built up area; locality; elevation Airport; landing field; landing strip...

A pamphlet describing topographic maps is available on request