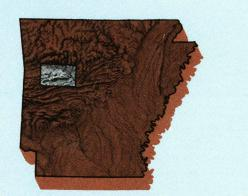


Russellville

35093-A1-TM-100


ARKANSAS

1:100 000-scale *metric* topographic map



30 X 60 MINUTE QUADRANGLE SHOWING

- Contours and elevations
- in meters
- Highways, roads and other manmade structures
- Water features
- Woodland areas Geographic names



Produced by the United States Geological Survey Compiled from USGS 1:24 000-scale topographic maps dated 1961-1983. Planimetry revised from aerial photographs taken 1980-1982 and other source data. Revised information not field checked. Map edited 1984 Projection and 10 000-meter grid, zone 15, Universal Transverse Mercator
25 000-foot grid ticks based on Arkansas coordinate system,

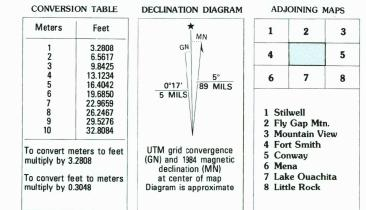
north zone 1927 North American Datum To place on the predicted North American Datum 1983, move the projection lines 6 meters south and 17 meters east

There may be private inholdings within the boundaries of the National or State reservations shown on this map

CONTOUR INTERVAL 40 METERS
SUPPLEMENTARY CONTOUR INTERVAL 20 METERS NATIONAL GEODETIC VERTICAL DATUM OF 1929

ELEVATIONS SHOWN TO THE NEAREST METER

THIS MAP COMPLIES WITH NATIONAL MAP ACCURACY STANDARDS



Topographic Map Symbols

Primary highway, hard surface	THE HAVE DESCRIPTION OF THE PARTY OF THE PAR	
Secondary highway, hard surface		
Light duty road, principal street, hard or improved surface \ldots		
Other road or street; trail		
Route marker: Interstate; U.S.; State		
Railroad: standard gage; narrow gage		.——
Bridge; overpass; underpass		
Tunnel: road; railroad		
Built up area; locality; elevation		• 155
Airport; landing field; landing strip	ranningskeinen	
National boundary		
State boundary		
County boundary		
National or State reservation boundary		
Land grant boundary		
U.S. public lands survey: range, township; section		
Range, township; section line: protracted		
Power transmission line; pipeline		
Dam; dam with lock		0
Cemetery; building		
Windmill; water well; spring	ž o	0~
Mine shaft; adit or cave; mine, quarry; gravel pit	∞ ≻	× ×
Campground; picnic area; U.S. location monument	*	•
Ruins; cliff dwelling.		
Distorted surface: strip mine, lava; sand		
Contours: index; intermediate; supplementary		
Bathymetric contours: index; intermediate		_
Stream, lake: perennial; intermittent	\sim	
Rapids, large and small; falls, large and small	*	
Area to be submerged; marsh, swamp		<u>III.</u>
Land subject to controlled inundation; woodland		
Scrub; mangrove		KEEN NO THE

A pamphlet describing topographic maps is available on request